A CLOSER LOOK AT ŠVENTOJI 2/4 – A STRATIFIED STONE AGE FISHING SITE IN COASTAL LITHUANIA, 3200-2600 CAL BC

GYTIS PILIČIAUSKAS¹, GIEDRĖ VAIKUTIENĖ², DALIA KISIELIENĖ³, ALDONA DAMUŠYTĖ⁴, GIEDRĖ PILIČIAUSKIENĖ⁵, KESTUTIS PESECKAS⁶, LUKAS GAIŽAUSKAS⁷

¹ Department of Archaeology, Lithuanian Institute of History, Kražiu 5, 01108 Vilnius, Lithuania, e-mail: gytis.piliciauskas@gmail.com ² Institute of Geosciences, Vilnius University, M. K. Čiurlionio 21/27, 03101 Vilnius, Lithuania,

e-mail: giedre.vaikutiene@gf.vu.lt

³ Laboratory of Quaternary Research, Nature Research Centre, Akademijos 2, 08412 Vilnius, Lithuania, e-mail: dalia.kisieliene@gamtc.lt

⁴ Lithuanian Geological Survey, S. Konarskio 35, 03123 Vilnius, Lithuania, e-mail: aldona.damusyte@lgt.lt

⁵ Department of Archaeology, Vilnius University, Universiteto 7, 01513 Vilnius, Lithuania, e-mail: giedrepils@gmail.com

⁶ Laboratory of Nuclear Geophysics and Radioecology, Geology and Geography Institute, Nature Research Centre, Akademijos 2, 08412 Vilnius, Lithuania, e-mail: kestas@utgardas.lt

⁷ Laboratory of Bedrock Geology, Nature Research Centre, Akademijos 2, 08412 Vilnius, Lithuania, e-mail: lukas.gaizauskas0@gmail.com

Šventoji 2/4, which is situated on the Lithuanian coast, is among the most important East Baltic Stone Age sites due to the extraordinary preservation of archaeological finds in waterlogged gyttja and due to extensive excavations ongoing since 1967. This paper presents the results of excavations in 2014 and subsequent laboratory analyses. This new research has allowed for the revision of the site's chronology and function as well as provided valuable environmental data. In 3200–2700 cal BC the site was used as a fishing station constructed in the deepest part of the shallow lagoonal lake. Remains of various fishing gear and other human waste left during fishing expeditions accumulated there. Enormous amounts of cranial fish bones left during the initial processing of the catch that was carried out directly at the fishery indicate that cyprinids, pike, and zander were mostly caught at the site. The site most likely continued to be used in similar way during the beginning of the Neolithic, although Globular Amphora culture fishermen did not process fish on the site and transported the entire catch to dwelling sites instead.

Keywords: Subneolithic, Neolithic, coastal Lithuania, fishing, environment.

Šventosios 2/4 radimvietė Lietuvos pajūryje yra viena iš svarbiausių Rytų Baltijos regiono akmens amžiaus vietovių dėl ypač gerai šlapiose ežerinėse nuosėdose išlikusių archeologinių radinių ir plačių archeologinių kasinėjimų, vykstančių nuo 1967 m. Šis straipsnis pristato 2014 m. kasinėjimų ir rastos medžiagos laboratorinių tyrimų rezultatus, kurie patikslino radimvietės chronologiją ir funkciją, suteikė vertingų žinių apie gamtinę jos aplinką. Pagal mūsų tyrimų rezultatus, tai buvusi žvejybvietė, įkurta giliausioje lagūninio ežero dalyje ir naudota 3200–2700 cal BC. Joje kaupėsi įvairios žvejybinės įrangos dalys, taip pat kitų veiklų atliekos, išmestos vandenin žvejojant. Daugybė gėlavandenių žuvų galvos kaulų aptikta buvusio ežero dumble, nes pirminis žuvies apdorojimas vyko žvejybvietėje. Daugiausia gaudytos karpinės žuvys, lydekos, sterkai. Šioje vietoje žvejota ir neolito pradžioje, tačiau Rutulinių amforų kultūros žvejai laimikio greičiausiai nedarinėjo žvejybvietėje, o visą gabeno į gyvenvietes.

Reikšminiai žodžiai: subneolitas, neolitas, Lietuvos pajūris, žvejyba, gamtinė aplinka.

INTRODUCTION

Šventoji 2/41 is the largest among many Stone and Bronze Age sites known in the Šventoji area along the Lithuanian coast (Fig. 1). An area of about 2,300 m² was excavated at the site in 1967, 1969, 1972, 1986-1995, 1997-1998, 2002-2005, and 2014-2015 (Fig. 2; Rimantienė 1979; 1980; 1996a; 2005; Juodagalvis, Simpson 2000; Brazaitis 2007; Piličiauskas et al. 2012; Piličiauskienė et al. 2015; Kurilienė et al. 2016). Most of these excavations were driven by scientific interest in the extraordinarily well-preserved artefacts, including those made of organic materials, by the presence of a stratified cultural layer, and by the great potential for paleoenvironmental studies. The site is unique in Lithuanian archaeology due to its huge size, a unique paleolandscape with the paleochannel still visible in modern topography (Fig. 2), and millions of fish bones densely accumulated in the lake sediment. In addition to purely scientific research, hundreds of test pits were investigated in 2006 and 2015 due to prospecting for future urban development, since the area of the site currently belongs to Palanga city, which is expanding rapidly into the drained bogs, including areas that have archaeological sites.

In 2014 we launched excavations at Šventoji 2/4 as a part of the project '*Neolithisation of coastal Lithuania*'. Several goals were set by our interdisciplinary team. The first one was to learn more about the pottery sequence in coastal Lithuania via precise documentation of stratigraphy and finds and also an extensive radiocarbon dating programme and age modelling. Since the site contains the youngest Subneolithic² (Porous Ware or Narva Ware according to previous classification) and the oldest Neolithic (Globular Amphora Ware) material culture, it presents a unique opportunity to learn about the process of neolithisation of coastal ecotones in the Southeastern Baltic. Furthermore, we expected to reconstruct environmental settings and to understand the function of the site through zooarchaeological, macro-botanical, and diatom analyses. The formation of the paleochannel and its probable impact for human activities on the site needed to be explained. However, we felt unable to answer these questions by analysing previously excavated materials, mostly because of the poor documentation standards employed during older field research as well as the lack of paleoenvironmental data securely related to different phases of site exploitation. Therefore, new excavations as well as new laboratory analyses were necessary. In this paper we are presenting the results of these various studies. Only a small part of them have been already published elsewhere (Piličiauskas, Heron 2015; Piličiauskas 2016).

SITE SITUATION AND DISCOVERY

Šventoji 2/4 is situated on the terrace formed by Littorina Sea during its maximal transgression ca. 5000 cal BC (Kabailienė, Rimantienė 1998; Damušytė 2011; Piličiauskas *et al.* 2015). The terrace extends like a band up to 4 km wide for 35 km from Pape Lake in the North to the mouth of the Rąžė River in the South (Fig. 1). It is mostly composed of fine to medium sand and its surface varies between -2 and 5 m a.s.l. Low-lying parts of the terrace are covered with lagoonal/lacustrine (silt and gyttja) and boggy (peat) sediments up to 2.5 m thick and therefore are called the Pajūris bog. Gyttja cover

¹ At first, Šventoji 2 and 4 were treated as separate sites (Rimantienė 1979; 1980; 1996a). These sites were described together only in the latest publication by Rimantienė (2005) because it was realised they both contain the same archaeological layers and that there is no gap between them. It was found that they were previously named differently since modern the road and drainage channel artificially divided the same site into two parts (Fig. 2).

² Subneolithic = pottery Mesolithic.

formed during the regression of the sea when the littoral parts of the sea bed became isolated from the sea by sandy bars. Today the western part of the terrace, which is very close to the modern coastline, is covered by recent dunes. In some places the sandy terrace has been cut by ancient river channels with beds of varying width, dug into the marine/ lagoonal sand and silt by 1 to 2 meters and sometimes reaching the Baltic Ice Lake or even glacial deposits (Piličiauskas *et al.* 2012; Piličiauskas 2016).

The Pajūris bog was heavily drained during the 19th and 20th centuries. The final and the most extensive drainage project occurred between 1966-1967. During these construction projects, most of the Šventoji wetland sites were discovered. Šventoji 2/4, for instance, was among many wetland sites discovered by a local youth, Mikelis Balčius, who collected various Stone Age finds from heaps of excavated gyttja and from the walls of freshly dug drainage ditches. The news about these finds reached Lithuanian archaeologist Rimutė Rimantienė, who soon after began extensive excavations at the site (Rimantienė 2005).

FIELD RESEARCH IN 2014

In 2014, an 18 m long and 2 m wide trench was investigated at Šventoji 2/4. It was dug on the slope of the paleochannel and oriented perpendicular to its shore. In order to obtain stratigraphic information from the whole width of the paleochannel, 9 boreholes were drilled with a soil corer 3 cm in diameter (Fig. 2). Since part of the archaeological layer lies below the

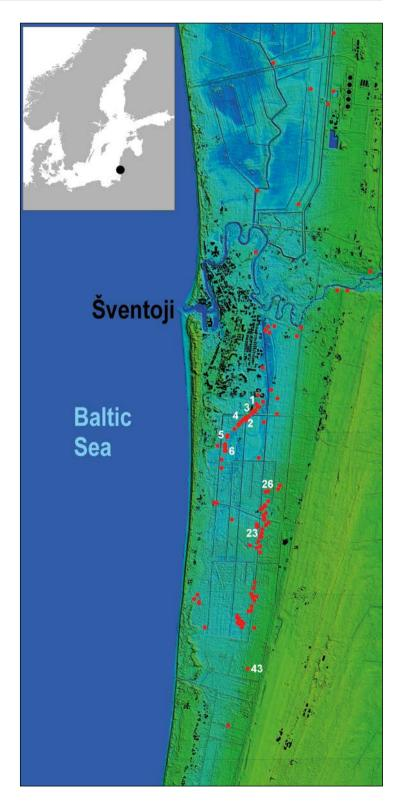


Fig. 1. Mesolithic - Bronze Age sites in Šventoji area. Drawing by G. Piličiauskas.

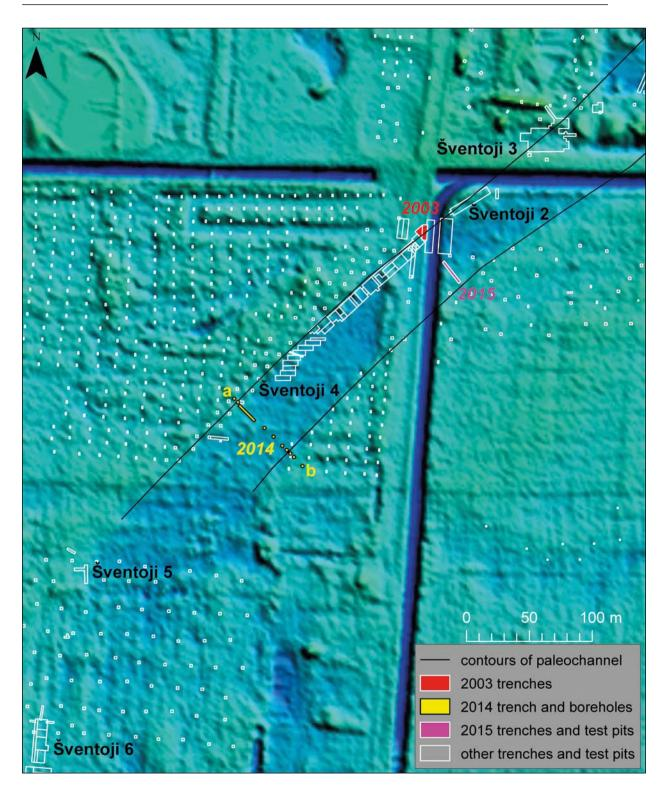


Fig. 2. Archaeological trenches, testpits, and boreholes excavated between 1967–2015 at Šventoji 2-6 sites plotted on a shaded map made using LIDAR data. *Drawing by G. Piličiauskas.*

water table, a water pump (we used Honda WX15) was used to remove water collecting in the deepest end of the trench (Fig. 3).

Wet sieving of gyttja proved to be highly inefficient, and therefore, the largest part of cultural layer was excavated with trowels and most of the finds were collected by hand. However, sandy gyttja with fish bone concentrations were cut out from the sediment as soil blocks up to 0.5 meter in diameter and up to 5 cm thick and then wet sieved under gently flowing water through 1 mm mesh sieves. Spatial data of individual finds and wetsieved gyttja blocks was recorded with a total station.

NATURAL STRATIGRAPHY

Two sections of different lengths and resolution were studied in order to understand the site's formation and chronology. Firstly, we recorded a section 18 meters long within the excavated trench and recorded the exact position of various finds and sampling spots (Fig. 4). Later this section was incorporated into a larger one, 76 m long, by adding and interpolating stratigraphic data recorded from 9 boreholes that was drilled in a straight

line and cutting the paleochannel perpendicularly (Fig. 5). This two-scaled approach to the site's natural stratigraphy was very useful when posing questions related to site formation and environment. The profile of the trench will be described first and then the stratigraphy of the whole paleochannel will be presented.

In the trench, topsoil made up of ploughed peat and gyttja was 0.4 m thick. Gyttja sediments were usually immediately followed below topsoil. Highly



Fig. 3. View of excavations at Šventoji 2/4 in 2014. Photo by G. Piličiauskas.

decomposed unploughed peat overlying gyttja survived only fragmentarily (Fig. 6). A gyttja layer was 0.3 m thick in the northwestern end of the trench and 2 m thick in the southeastern end of the trench. Plant detritus (e.g. *Trapa natans* fruits, tree leaves and twigs) was common in the middle and lower part of the gyttja, while the uppermost part was dry, cracked and contained no plant remains (Fig. 6). The lower part of the gyttja was much sandier and contained small lenses of fine, sometimes coarse or even gravelly

GYTIS PILIČIAUSKAS, GIEDRĖ VAIKUTIENĖ, DALIA KISIELIENĖ, ALDONA DAMUŠYTĖ, GIEDRĖ PILIČIAUSKIENĖ, KĘSTUTIS PESECKAS, LUKAS GAIŽAUSKAS

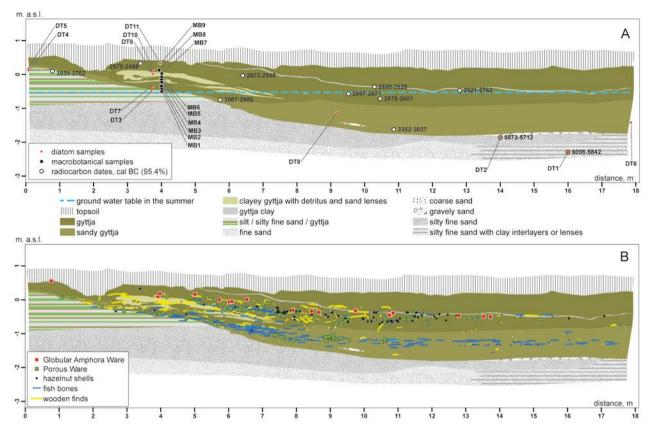


Fig. 4. Natural (A) and cultural (B) stratigraphy in the 2014 trench at Šventoji 2/4. Soil samples for macro-botanical (MB1-9) and diatom (DT1-11) analyses are indicated. ¹⁴C dated terrestrial samples are indicated by calibrated ages with a 95 % probability ranges. *Drawing by G. Piličiauskas*.

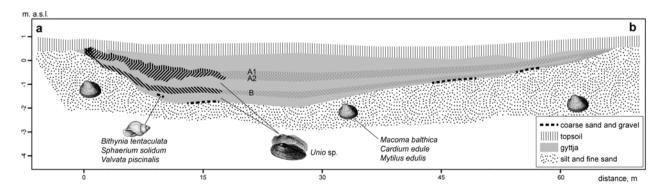


Fig. 5. Section of paleochannel exaggerated by a factor of 3 and with mollusc species and archaeological layers (A1, A2 and B) indicated. *Drawing by G. Piličiauskas*.



Fig. 6. Example of stratigraphy in the northwestern slope of the paleochannel. Šventoji 2/4, trench of 2014. Photo by G. Piličiauskas.

sand. On the slope of the ancient paleochannel, where artefact density was highest, gyttja was of lighter colour and more clayey (Fig. 4 and 6). Gyttja was underlain by laminated silt/fine sand/gyttja sediments that have been completely washed out in the deepest parts of the paleochannel. Deeper lying silty sand also contained organic inclusions, mainly consisting of plant remains. The same or very similar stratigraphies of the northwestern slope of the paleochannel were recorded during previous excavations of Šventoji 2/4, although in less detail (Juodagalvis, Simpson 2000; Rimantienė 2005; Brazaitis 2007).

Drilling in the other parts of paleochannel showed that the whole bed is filled with gyttja.

However, the southeastern slope of paleochannel has a slightly different topography to that of the northwestern slope, the former being shallower and less steep. Lenses or thin interlayers of gravelly sand were also documented in the very bottom of the paleochannel outside the trench (Fig. 5).

111

PH AND PRESERVATION OF ORGANIC REMAINS

Acidity/alkalinity or pH of the archaeological layer (gyttja), underlying lagoonal sediments (silt) and ground water was measured by using an Adwa AD 111 pH-ORP meter combined with an A1230B electrode (Table 1).

No	depth, m	m a.s.l.	description	pН
1	0.68	0.13	gyttja brown, cracked due to drying	4.2
2	0.80	0.01	clayey gyttja	4.3
3	1.17	-0.36	sandy gyttja	5.7
4	1.30	-0.49	silt below archaeological layer	6.6
5	0.97	-0.33	ground water	5.6

Table 1. pH values of the archaeological layer (gyttja), lagoonal sediments (silt) and ground water at Šventoji 2/4.

The upper part of archaeological layer (samples No 1 and 2 in Table 1) with pH values of 4.2 and 4.3 demonstrates an acidic environment. The bottom part of the gyttja (sample No. 3 in Table 1) with a pH value of 5.7 is less acidic, although it is still too acidic to preserve mollusc shells. Only thin coatings of *Unio* sp. shells were documented during the excavation of the middle and lower parts of the gyttja (Fig. 5). However, in general, modest acidity in the layer did not prevent the preservation of bones and wooden objects, which were found in great numbers in 2014 as well as during previous excavations. As could be expected, wood was much better preserved in the lower part of the archaeological layer, lying beneath the water table rather than above it.

MOLLUSCS

Fossil molluscs were collected directly during excavation or picked out from borehole cores and sediment samples. In the laboratory, fossil molluscs were selected by sieving, using a mesh diameter of up to 1 mm, or by exposing the sediment to a 10 % sodium pyrophosphate (Na5P3O10) solution for the isolation of water insoluble mollusc shells and valves. Fossil molluscs were identified using the naked eye and a binocular microscope. The identification reliability was verified by comparing fossil molluscs with the collection of Baltic Sea molluscs (Kessel 1958) and using malacofauna atlases (Šivickis 1960; Glöer, Meier-Brook 1998; Tavast 2000; Gurskas 2010).

At various depths of the gyttja, starting from the very bottom, thin coatings of Unio sp. shells, most likely of Unio tumidus, were observed. Their main bodies were completely dissolved due to humic acids. Unio tumidus prefers sandy and muddy bottoms of lakes, oxbows, and slowly running rivers (Šivickis 1960). From the bottom part of gyttja, which contained much sand, as well as from the lenses of sand within gyttja, shells of Bithynia tentaculata, Sphaerium solidum, and Valvata piscinalis were recovered (Fig. 5). Today Bithynia tentaculata inhabits freshwater ponds, lakes, and channels (Šivickis 1960). Sphaerium solidum lives on sandy bottoms of rivers and lakes (Gurskas 2010). Valvata piscinalis prefer muddy bottoms of standing or slowly running freshwater water bodies (Gurskas 2010).

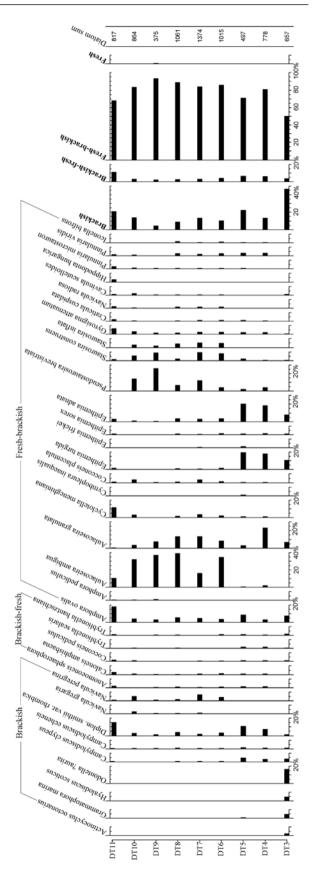
Silty and sandy sediments lying below gyttja contained fragments of 3 marine mollusc species: *Macoma balthica, Cardium edule,* and *Mytilus edulis.* All of these taxa inhabit the rocky offshore of the tidal zone. These mollusc communities are characteristic of shallow (up to 5–10 m in depth) littoral zones with sandy or silty (fossil valves of *M. baltica*) or sometimes rocky (fossil *Mytilus edulis*) bottoms in the areas containing boulders, gravel, or pebbles (*M. baltica* and *M. edulis* community) (Kessel 1958; Oleninas *et al.* 1996). They were typical for the Littorina Sea ecosystem (Damušytė 2011).

DIATOMS

Eleven soil samples, each 2 cm thick and 20 ml in volume, were taken from the trench wall and from borehole cores for diatom analysis (Fig. 4A). Sediment samples were prepared in laboratory following the techniques described in Battarbee (1986). Diatom species were identified under 'Nikon Eclipse 200' microscope (magnification x1000). Identification of taxa was based mainly on Krammer & Lange-Bertalot (1986-1991), also using Snoeijs (1993), Snoeijs, Vilbaste (1994), Snoeijs, Potapova (1995), Snoeijs, Kasperovičienė (1996), and Snoeijs, Balashova (1998). Ecological requirements of diatom taxa are described mainly using the checklists of Van Dam et al. (1994) and Barinova et al. (2006). Ecological groups were divided according to salinity (Van Dam et al. 1994): fresh - <0.2%; fresh-brackish - <0.9%; brackish-fresh - ‰0.9-1.8; brackish - 1.8-9.0‰. For the calculation and presentation of the diatom data, the program TILIA (Grimm 2011) was applied. Taxa occurring in a relative abundance of >1 % in the sediment samples are presented in the diatom diagram. Names of diatom taxa were checked and updated using taxonomic nomenclature in the AlgaeBase database.

Two samples (DT1 and DT2) from the lowermost layer, made up of silty fine sand, did not contain any diatoms. Sample DT3 was taken from laminated sandy and silty sediments, which included more organics when compared with samples DT1 and DT2. In DT3 taxa characteristic for marine environments (benthic Odontella ?aurita, Grammatophora marina, Hyalodiscus scoticus and planktonic Actinocyclus octonarius), which were common for Littorina Sea littoral zone, made up 45 % of the sample's composition (Fig. 7). Samples DT4 and DT5 were taken from the upper part of the same laminated sandy and silty sediments, immediately below gyttja (Fig. 4A). The amount of fresh-brackish diatoms (e.g. Aulacoseira granulata, Epithemia adnata, E. turgida, Amphora ovalis, Pinnularia viridis, Gyrosigma attenuatum) increases in both samples compared to DT3, although brackish diatoms (e.g. Diploneis smithii var. rhombica and Campylodiscus clypeus) are still present (Fig. 7). Sediments were deposited

Fig. 7. Diagrams showing the results of diatom analysis at Šventoji 2/4. Samples are listed chronologically, with the oldest at the bottom and the youngest at the top, and according to the stratigraphy (see Fig. 4A). *Compiled by G. Vaikutienė*.



in shallow freshwater environment probably under the influence of permanent, but minor intrusions of brackish water. The structure of the diatom assemblage changes considerably in gyttja samples DT6-DT10 with significant increase in freshbrackish planktonic (e.g. Aulacoseira ambigua and A. granulata) and benthic (e.g. Pseudostaurosira brevistriata and Staurosira construens) diatoms (Fig. 7). From these results we can glean that the environment became almost freshwater with insignificant inflows of brackish water. In the topmost sample, DT11, there was an increased amount of benthic brackish diatoms (mainly Diploneis smithii var. rhombica) and a slightly decreased percentage of planktonic fresh-brackish taxa that can be observed. Such changes in the diatom composition indicate a fall of the water level in the basin and negligible intrusions of brackish water.

PLANT MACROREMAINS

Nine soil samples, 5 cm thick each, were taken for macro-botanical analysis from a single column in the trench wall in 2014 (Fig. 4A). The analysis was performed at the Laboratory of Quaternary Research at Nature Research Centre in Vilnius. The organic macro-remains were extracted from subsamples of 2 litres each by wet sieving through a screen with a mesh size of 200 μ m. The dried material was sorted using a stereomicroscope with 10–120 x magnification, and plant macrofossils were identified using atlases of Grigas (1986), Cappers *et al.* (2006), Berggren (1969; 1981), and the reference collection of modern plants. Plant remains belonging to 48 plant taxa were identified. Results of macro-botanical analysis are presented in table 2 and figure 8.

Sample MB1 was taken from laminated sandy and silty sediments below the archaeological layer

(Fig. 4A). Remains of *Ruppia maritima*, *Zannichelia palustris* and *Chara* sp. dominated in this sample (Table 2). These aquatic plants together with *Salicornia europaea* belong to the group of halophytic plants characterizing a brackish water environment. Most of the aquatic plant taxa identified in MB1 prefer the depth of 0.4–1.5 m, though they could have tolerated deeper waters. Finds of *Menyanthes trifoliata*, which thrives in shallow, low-nutrient pools, peat bogs and marshes, attests sediment formation in the shallow zone of the body of water or in close proximity to it.

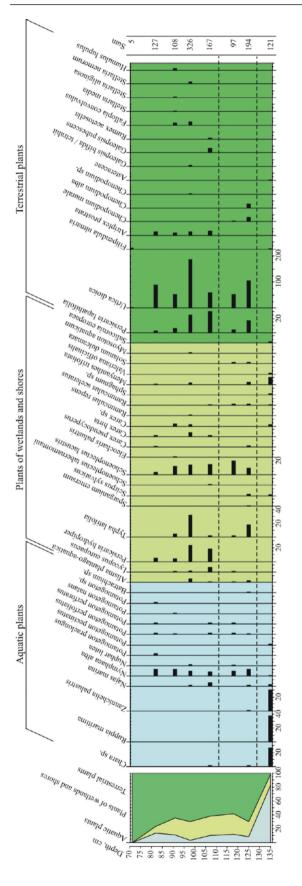
The composition of plant macro-remain assemblages identified in the gyttja samples MB2-MB9 greatly differs from that of MB1. Halophytes disappear from the palaeoflora, while freshwater taxa prevail. In gyttja, Nymphaea alba, accompanied by Najas marina and Potamogeton perfoliatus, dominates among aquatic plants, while the number of wetland and terrestrial plants increases considerably (Fig. 8). Water chestnut (Trapa natans) fruits were not identified in the gyttja samples (Table 2), but were found in great numbers during the excavations, starting from the bottom of gyttja sediments up to its dry and cracked upper layer (Fig. 6). Most of them were waterlogged and uncharred and therefore should be considered as natural ecofacts that sunk in the lake in their natural habitat or nearbyit. Today Trapa natans is extinct in Lithuania, but still grows in the modern-day neighbouring country of Belarus and in several lakes in Eastern Latvia (Ванкина 1970). In the temperate zone, Trapa natans prefers to grow at the depth of 0.5-2.5 meters in nutrient-rich, shallow, and warm bodies of water with muddy bottoms and standing or sluggish water.³

In samples MB2-MB9, Typha latifolia, Schoenoplectus lacustris, Alisma plantago-aquatica, Scirpus sylvaticus, Ranunculus sceleratus were

³ A very detailed overview with many references cited of *Trapa natans* in its modern and prehistoric habitats and its distribution across Eastern Europe has been provided by Ahlqvist (2007).

				Samp	le depth	/code			
Plant species	1.35	1.25	1.18	1.07	0.98	0.91	0.82	0.71	0.5
•	MB1	MB2	MB3	MB4	MB5	MB6	MB7	MB8	MB9
Chara sp.	27	1		1					
Ruppia maritima	38								
Zannichelia palustris	30	1							
Najas marina	3	2		6	2				
Nymphaeae alba	1	10	7	6	7	10	10		
Nuphar lutea			1		2				
Potamogeton praelongus							2		
Potamogeton pectinatus	1								
Potamogeton perfoliatus		1	2	2		1	2		
Potamogeton natans		-	_	_		1	_		
Potamogeton sp.						-	1		
Batrachium sp.		1					-		
Alisma plantago-aquatica		3	1	1	5				
Lycopus europaeus			1	7	2	1			
Persicaria hydropiper			1	18	23	4	5		
Typha latifolia		18	2	2	32	5			
Sparganium emersum		10			52				
	1	2							
Scirpus sylvaticus	1	2		1					
Schoenoplectus tabernamontani		10	20		14	12	4		
Schoenoplectus lacustris		10	20	15	14	12	4		
Eleocharis palustris						1	1		
Carex pseudocyperus		2			6		1		
Carex hirta				2	6		2		
Carex sp.	2				2	3			
Ranunculus repens					1				
Ranunculus sceleratus	1	2	2	1					
Sphagnum sp.	2								
Menyanthes trifoliata	10	3			2		1		
Valeriana officinalis	1								
Solanum dulcamara		2	2						
Salicornia europaea	2								
Myosoton aquaticum					4				
Persicaria lapathifolia		17	4	30	25	6	2	3	
Urtica dioica		106	52	60	186	53	90	2	
Filipendula ulmaria	1								
Chenopodium murale		6	1						
Chenopodium alba		6							
Chenopodium sp.					1				
Asteraceae	1								
Galeopsis bifida/ tetrahit					2				
Galeopsis pubescens				6					
Rumex acetosella				1					
Atriplex prostrata				6	5	4	5		
Fallopia convolvulus					5	3			
Stellaria media						1			
Stellaria uliginosa		İ	İ	l		1	İ	İ	
Humulus lupulus						2			

Table 2. Results of macro-botanical analysis at Šventoji 2/4.For the sampling locations see Fig. 4A.



identified among wetland and shore plants. Nowadays these taxa are found in flooded environments with standing or slowly running water. On the drier banks of the former lake or inflowing rivers, *Urtica dioica*, *Persicaria lapathifolia*, and *Chenopodium* sp. were common. In sample MB4 *Galeopsis pubescens*, *Atriplex prostrata*, and *Rumex acetosella* occur. These plants are common as the initial vegetation of eroded soils and perhaps may be related with onshore human activities. Samples MB8 and MB9 were taken from the upper part of the gyttja where organics were badly preserved due to overdrying of the lacustrine sediments. Therefore, MB8 contained only very few plant remains, while MB9 had none at all (Table 2).

CULTURAL STRATIGRAPHY

No archaeological finds were found in the sandy and silty deposits below the gyttja at Šventoji 2/4. Most of them were recovered from the gyttja, while very few were found in the ploughed topsoil. In the latter, tiny potsherds of Porous Ware were found, which were uplifted from the deeper-lying gyttja during the excavation of the drainage ditches in 1966–1967 and later were fragmented and dispersed by ploughing.

Not all parts of the gyttja contained artefacts and their density was very different depending on the depth and distance to the slope of the paleochannel. Ceramic potsherds, regardless of their type, were mostly concentrated in the northwestern slope of the paleochannel (Fig. 4B). However, we know from the 2006 and 2015 excavations that they were also present in the middle part and on the opposite slope of the paleochannel, although in smaller numbers (Brazaitis 2007; Kurilienė *et al.* 2016). The whole paleochannel

Fig. 8. Diagram showing sums of identified plant taxa per sample at Šventoji 2/4, which were grouped into 3 classes according to the habitat type. *Compiled by D. Kisielienė*.

was filled with human waste, although the density of it is higher on slope areas and particularly on the northwestern slope (Fig 5).

Two archaeological layers, characterized by a greater density of archaeological finds may be distinguished within the gyttja (Fig. 4B and 5). The lower one was referred to as layer B, while the upper one was referred to as A by Rimantienė (2005). In general, we will follow that designation. The lower archaeological layer B was about 0.2-0.3 meters thick and culturally homogenous. It contained only organic-tempered Porous Ware pottery (Fig. 9B), including an almost intact large pointed-base vessel (Fig. 10). Layer B does not begin from the bottom of the gyttja, however. The oldest gyttja, up to 0.5 m thick, contained very few wooden artefacts and fish bones and no pottery. A distinct archaeological layer (B) with many artefacts and a high concentration of fish bones began just above it (Fig. 11). In layer B, fish bones were often found densely packed into lenses of sandy gyttja. Among them burnt bones and charcoal were present, which indicates an anthropogenic origin of these remains. This was also confirmed by the unnatural composition of the fish bone assemblage (see chapter on bones).

The upper archaeological layer (A) was 0.3-0.5 m thick and separated from the lower lying layer B by about 0.5 m thick gyttja without pottery, but still containing some wooden artefacts and fish bones, which were probably eroded from the horizon of B and redeposited in between B and A (Fig. 4B). It is also important to note that in the slope zone many fragments of burnt reed were noted in the gyttja in between layers A and B. Layer A, however, is not homogenous culturally. It contains potsherds of Porous (Fig. 9:A2) and Globular Amphora (Fig. 12) wares. The latter were always found above the former (Fig. 4B). This allows the archaeological layer A to be divided into Neolithic (A1) and Subneolithic (A2) horizons (Fig. 5). Unfortunately, pottery fragments of both types were too scarce to draw a precise boundary between the Neolithic and Subneolithic horizons. From the limited data, it seems that the youngest Subneolithic horizon (A2) is about 0.2 meters thick, while the Neolithic one (A1) is only several centimetres thick.

Two four cm thick interlayer of lighter-coloured clayey gyttja marks the end of the deposition of human waste. Only a few wooden artefacts and sporadic fish bones were found above this interlayer and these appear to have been eroded following their deposition.

As aforementioned, in other parts of the paleochannel the same natural stratigraphy was documented during previous excavations (Juodagalvis, Simpson 2000; Rimantienė 2005; Brazaitis 2007). The same, however, cannot be said about archaeological stratigraphy. All archaeologists who excavated at Šventoji 2/4 noted that artefacts are distributed in two distinct layers separated by sterile gyttja. However, R. Rimantienė and V. Juodagalvis claimed that all artefacts from the upper layer (A) belonged exclusively to the Globular Amphora culture (hereinafter GAC), while all Porous Ware potsherds were found only in the lower layer (B) (Juodagalvis, Simpson 2000; Rimantienė 2005). A short paper on excavations in 2006 does not include information about archaeological stratigraphy, unfortunately (Brazaitis 2007). However, the data from the excavations in 2014 contradicts Rimantiene's and Juodagalvis's position and proves that layer A contains both Subneolithic and Neolithic pottery. The results of excavations in the southeastern part of the paleochannel in 2015 are important in this regard since the results correspond to the data from the excavation in 2014, with two types of pottery recorded in layer A (Kurilienė et al. 2016). In order to verify cultural stratigraphy in older trenches, we plotted organic-tempered Subneolithic and mineraltempered Neolithic pottery fragments from the 2003 trench excavated by V. Juodagalvis into a single profile. This profile again shows that 2 types of

archaeological layer	po	ottery		orked nber	1	lint	othe	r rocks		wood		hazelnut shells	burnt water
layer	n	g	n	g	n	g	n	g	laths	chips	other	shells	chestnuts
A1	17	458					14	2853				2	
A2	43	746	2	0.2	1	10.1	12	1616	81	71	71	62	21
В	33	513*	1	0.6			6	182				4	2
ploughed zone	26	14	2	3.5			2	7					
sum	119	1731*	5	4.3	1	10.1	34	4658		223		68	23

Table 3. Numbers of archaeological finds including hazelnut shells and burnt water chestnuts found in 2014 trench at Šventoji 2/4 according archaeological stratigraphy. * –weight of the almost intact Porous Ware vessel was not included.

pottery are present in the upper archaeological layer A (Fig. 13). It should be noted that the 2003 trench was situated 200 m from the 2014 trench, although it has been excavated on the same northwestern slope of the paleochannel (Fig. 2). The 2003 trench profile provides a hint as to why Rimantienė and Juodagalvis described the cultural stratigraphy differently than our and Kurilienė *et al.*'s study (2016). It seems that in previously excavated trenches that GAC pottery clearly dominates in layer A (Fig. 13), while in the 2014 trench Porous Ware was more numerous (Fig. 4B). Perhaps the amount of Porous Ware potsherds in layer A was too low for previous researchers to be confident about the presence of Subneolithic materials in layer A.

ARTEFACTS

In the 2014 trench 223 wooden and 123 ceramic finds were recovered. Various wooden artefacts from small chips to poles with sharpened ends were found at various depths, including the intermediate space between layers A and B (Fig. 4B); therefore their attribution to particular archaeological layer was complicated in many cases. Furthermore, floatability of the wooden objects should be taken into account, as it may lead to a considerable time gap between the discard of a wooden artefact and its eventual burial in the muddy sediment of the lake or river bottom. The distribution of artefacts of various types according to archaeological horizons is provided in Table 3.

In total, only 118 potsherds and 1 almost intact vessel were found in the 36 m² size trench during the 2014 excavation at Šventoji 2/4. The pottery density in all archaeological layers therefore could be described as low and uncharacteristic of a dwelling zone. In layer B, 36 potsherds and 1 vessel were found. Vessels were shell-tempered and undecorated and had pointed bases and straight rims with round or flattened edges (Fig. 9:B). Pottery from horizon A2 was also tempered with shell mostly, although in combination with small amounts of mineral temper in some cases. Bases were pointed like in layer B, but rims were of different shapes: straight, with edges slanted inward (Fig. 9:A2). Vessels' upper parts and edges were ornamented with knot/plait impressions (Fig. 9:A2). Pottery from layer B and horizon A2 should be attributed to Porous Ware, which was produced by the last hunters-gatherers in the Southeastern Baltic.

Neolithic pottery from horizon A1 differs greatly from the Subneolithic pottery of horizon A2 and layer B in all aspects. It was tempered with coarse crushed stone (2–4 mm size grains), and is flat-bottomed, has S-profile walls, cord ornamentation, knobs and lugs attached (Fig. 12). Amphorae and vase-like vessels have been recovered. Pottery from horizon




Fig. 9. Porous Ware potsherds from layers B and A2 at Šventoji 2/4. Drawing and photo by G. Piličiauskas.



Fig. 10. Porous Ware vessel with the pointed base broken off, found in layer B of Šventoji 2/4 in 2014. *Photo by G. Piličiauskas*.

A1 should be attributed to Globular Amphora Ware, which is one of the first Neolithic pottery types in the Southeastern Baltic.

In all three archaeological layers/horizons some potsherds had plant materials adhering to their flat surfaces and even along the breaks (Fig. 14:1–2). It seems that potsherds were wrapped with tree bast thread and may have been used as light-weighted net sinkers instead of ending up as simple kitchen waste. This also raises the question whether all potsherds with drilled holes (e.g. Fig. 14:3) are from repaired vessels indeed? Perhaps some holes were drilled with an intention to reuse pottery fragments as net sinkers.

Only 5 worked amber pieces, 4 flakes and 1 preform, were found. They were present in layers A2 and B as well as in the ploughed zone. The only flint



Fig. 11. Accumulation of freshwater fish bones uncovered in layer B of Šventoji 2/4. *Photo by G. Piličiauskas*.

artefact was a bipolar core 4 cm long that was found in horizon A2. Among 34 other rock specimens, 26 were unworked beach pebbles, usually 3–10 cm in size, 3 were net sinkers made of flat notched sandstone pebbles, and 5 were flakes and crumbles. Most of the unworked pebbles could also have served as net sinkers, since during previous excavations at Šventoji 2/4 and at other Šventoji sites similar specimens were sometimes found tied with wood bast or wrapped in birch bark (Rimantienė 2005).

Because all 3 archaeological layers/horizons were waterlogged, wooden tools and processing waste composed the largest category of finds at Šventoji 2/4. However, they were highly fragmented and sometimes parts of them that protruded outside the trench were not recovered. Therefore, the original size, form, and function of wooden objects was only

121




Fig. 12. GAC potsherds from layer A1 at Šventoji 2/4 in 2014. Drawing and photo by G. Piličiauskas.



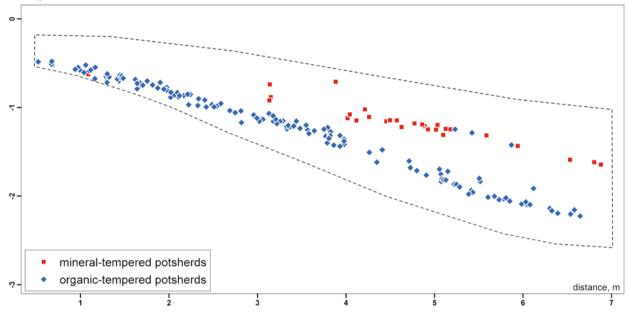


Fig. 13. Cultural stratigraphy in the 2003 excavations at Šventoji 2/4. Note the two types of pottery present in the upper archaeological layer. *Drawing by L. Gaižauskas*.

rarely clear. Wood taxa were identified by analysing thin sections under Optica B-193 bright-field microscope, between 40 and 1000x magnification. The identification of wood anatomical features was based on Wheeler (2011) and Schoch *et al.* (2004).

Fragments of pine laths were most numerous among wooden finds (Table 3). These fragments usually were only a few cm long, although the largest was 0.8 m in length. However, from other Subneolithic sites in the Šventoji area and in the East Baltic we know that they could reach 2 m long and were used as the main material for the construction of stationary fishing gear, such as fences and traps (Lozovski 1999; Rimantienė 2005; Bērziņš 2008; Koivisto 2012). A small fragment of a fishing basket or screen found in 2014 (Fig. 15) proves that sometimes laths were attached to wooden frame with lime (?) bast threads. Pine laths were found in layers B and A2 in large numbers and were certainly widely used during the Subneolithic in Šventoji. Whether they were used in the Neolithic is a complicated question. Several lath fragments were found in the same depth

or even above GAC potsherds, but these few finds may be outwashed from older sediments and redeposited. In 2015, a fish fence or screen was uncovered at Šventoji 58. The screen was dated to 2619–2462 cal BC and was ascribed to the Corded Ware culture. It is interesting to note that this find was not made of pine laths, but of hazel twigs bound together with lime bast (Piličiauskas *et al.* in prep.). Therefore, it seems that Corded Ware fishermen did not use pine laths on the Lithuania coast.

Wood chips were numerous in all layers. They were most likely discarded while mounting and repairing stationary fishing gear. Chips were cut from alder, elm, willow, ash and hazel tree trunks and branches. Hazel and ash were mostly used for thin sticks of unknown function, only 2-3 cm in diameter, sometimes with one end sharpened. In all archaeological layers, bark fragments of unidentified wood taxa up to 0.6 m in size were present. They were absent in other parts of the gyttja and therefore were most likely discarded by humans. Some bark fragments have visible cut marks (Fig. 16).



Fig. 14. Porous Ware potsherds from the 2014 trench at Šventoji 2/4 with plant materials adhering to the surface or preserved inside the drilled holes, which may have been used as very light net sinkers. *Photo by G. Piličiauskas*.

Rimantienė (2005) wrote that in the area of about 2000 m² excavated at Šventoji 2/4, only 66 poles were uncovered and all were less than 6 cm in diameter. In 2014, only 2 fragments of horizontally lying poles with sharpened ends were found. They were recovered from layers B and A2 and were made from young willow and hazel trunks respectively. Both were only 3–4 cm thick. In layer A2, a third pole of unidentified wood was uncovered and was still standing in vertical position. It was only 0.47 m long and had both ends sharpened.

A badly preserved wooden hoe 1.3 m long was found in horizon A2. It was made from a branch of an ash tree by rounding and flattening the stem



Fig. 15. Fragment of fish screen or basket made of pine laths attached with lime (?) bast binding to a hazel frame. Šventoji 2/4, layer A2. *Photo by G. Piličiauskas*.



Fig. 16. Bark of unidentified tree with incisions on the inside surface that was found in layer A1 of Šventoji 2/4 site. *Photo by G. Piličiauskas.*



Fig. 17. Fragment of a trough made of ash wood in layer B of Šventoji 2/4. *Photo by G. Piličiauskas*.



Fig. 18. Leister prongs made of ash wood that was found in horizon A2 of Šventoji 2/4. *Photo by G. Piličiauskas*.

part. Such tools are known at other Subneolithic sites in the East Baltic - Šventoji 1, 3, 6 and 23, Sārnate and Zvidze (Ванкина 1970; Лозе 1988; Rimantienė 2005). However, it is still not clear whether these tools were used to cultivate plants or to collect wild resources (Piličiauskas et al. 2017a). A fragment of a trough made of ash wood was uncovered from layer B (Fig. 17). The fishing spear is another wooden tool type well known from previous excavations in Šventoji. Two leister prongs made of ash wood were found together in horizon A2 (Fig. 18). Charcoal or partly charred wood fragments were extremely rare in the trench. 9 were found in total and 6 of them, mostly of alder tree, in horizon A2. It is interesting to note that waterlogged hazelnut shells and charred water chestnuts have also been found mostly in A2 horizon (Fig. 4B; Table 3). Such distributional pattern implies that they were more likely human waste rather than natural remains.

If we would compare these finds with those that have been recovered during previous excavation campaigns at Šventoji 2/4, it is clear that they are not different, although the latter are much more diverse in types, forms, and functions because of the larger area that was excavated. For instance, they include wooden axe sockets and handles, scoops, mauls, paddles, bows and logboat fragments, digging sticks, birch bark and lime bast vessels, birch bark floats, bone net needles, scrapers, awls and harpoons, animal teeth pendants, non-shaft-hole stone axes, lime (?) bast net fragments, and even wooden pole with a carved human head in its upper end (Rimantienė 2005). During previous excavations a much larger pottery assemblage compared to that of 2014 trench was collected. However, in many cases it is not clear in which archaeological layer or horizon a particular potsherd was found.

FAUNAL REMAINS

Mammals and birds

More than 20,000 bone and teeth fragments were collected at Šventoji 2/4 in 2014. From these only 17 were of mammals and birds (Table 4). Ten bones found in layer B were identified as seal, common vole, roe deer, unidentified ungulates, and unidentified birds. Five bones from horizon A2 were identified as to seal, elk, and unidentified birds. However, no mammalian or bird bones were found in horizon A1. Seal bones from all layers consisted of vertebrae and ribs, which could not be identified to the level of species. All 4 bird bone fragments were from long bones, and therefore the determination of their species was also not possible.

Cultural layer/ horizon	Species/family	Number of bones
	Phocidae	3
A2	Alces alces	1
	unidentified birds	2
	Phocidae	3
	Microtus arvalis	3
В	Capreolus capreolus	1
	unidentified ungulates	2
	unidentified birds	2
Total number		17

Table 4. Mammal and bird bone numbers according cultural layers/horizons found at Šventoji 2/4 in 2014.

From the assemblage recovered in earlier excavations, 450 mammal and bird bones were identified (Stančikaitė *et al.* 2009). Among them seal bones (n=238) dominated, but bird bones, mostly of water fowl, were also numerous (n=108). Forest game was represented by boar (*Sus scrofa*; n=46), beaver (*Castor fiber*; n=30), red deer (*Cervus elaphus*; n=21), aurochs (*Bos primigenius*; n=19), and elk (*Alces alces*; n=18). The same tendency, where the zooarchaeological material is dominated by seal, is

also evident in the contemporaneous dwelling sites of Šventoji 23 and 26. Zooarchaeological data from Šventoji 2/4 site shows that the Subneolithic-Neolithic⁴ fishermen's diet in time of fishing expeditions was not restricted to fish. They also ate seals, forest game, and water fowl.

Fish

Fish bones clearly dominated the faunal assemblage of Šventoji 2/4. However, their distribution according to cultural layers/horizons is extremely uneven. From more than 20,000 fish bone fragments only 14 were found in horizon A1, 311 in A2, and all others were found in layer B (Table 5).

Layer/horizon	Number of bones	Identified
A1	14	4
A2	311	49
В	ca. 20,000	4109

Table 5. Number of fish bones according culturallayers/horizons found at Šventoji 2/4 in 2014.

Fish bone identifications were carried out using the comparative reference collection. Quantification of the fish remains was based on a count of the total number of identified specimens (NISP) of each taxon. The size of the fish was determined by the fish of a known length in a reference collection.

From 14 fish bones assigned to the Neolithic horizon A1, 4 were identified as cyprinids and 1 as pike. However, due to unclear boundary between horizons A1 and A2, all or a fraction of these 14 bones may belong to the Subneolithic horizon A2.

More fish bones (n=311) were recovered from the Subneolithic horizon A2. From these 49 (15.8 %) were identified to the level of species or family. Among them cranial and fin bones (67.7 %) outnumbered spinal bones (33.3 %). However, all fish bones in

horizon A2 were handpicked and cranial bones are easier to spot than vertebrae during excavation. This may have a direct impact on their larger presence in the assemblage. All fish bones belong to freshwater species: pike (34.7 %), zander (24.5 %), and cyprinids (34.4 %) (Fig. 19). This corroborates diatom and macro-botanical data and attests the mainly freshwater character of Šventoji lagoonal lake during the Neolithic. However, the number of identified bones was too low for a reliable reconstruction of dominant lengths of various fish taxa from layer A2.

In the assemblage of around 20,000 fish bone fragments found in layer B, cranial and fin bones (72.3 %) vastly outnumbered spinal bones (27.7 %), as was already observed in horizon A2. Burnt bones of large and medium size individuals comprised 0.3 % in the assemblage. The composition of the assemblage and the small amount of burnt bones, together with close spatial associations between fish bones, pottery and other human waste, confirms that the deposition of fish bones at Šventoji 2/4 is of an anthropogenic nature rather than due to natural causes as it once was proposed (Stančikaitė et al. 2009). Most of recovered vertebrae belong to small cyprinids and perch, while the vertebrae of larger fish were usually the ones closest to cranial part of the skeleton. 4,109 have been identified to the level of species or family. At least 16 fish taxa were attested. The majority of bones (98.5 %) belong to at least 10 freshwater fish taxa. Cyprinids (82.2 %) were most numerous (Fig. 20). A large part of their bones were not identified to the level of species, although it is likely that most of them belong to bream (Abramis brama). Bream bones (24.6 %) were most common among cyprinid bones identified to the level of species. Other cyprinid species, such as common rudd (Scardinius erythrophthalmus; 0.6 %), tench (Tinca tinca; 0.6 %), and roach (Rutilus rutilus; 0.3 %) were much less numerous. Among predatory fish,

⁴ Numbers of bones from older excavations were sometimes not ascribed to different horizons.

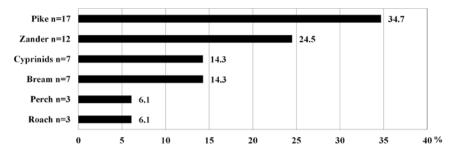


Fig. 19. Fish bone species from layer A2 of Šventoji 2/4. Compiled by G. Piličiauskienė.

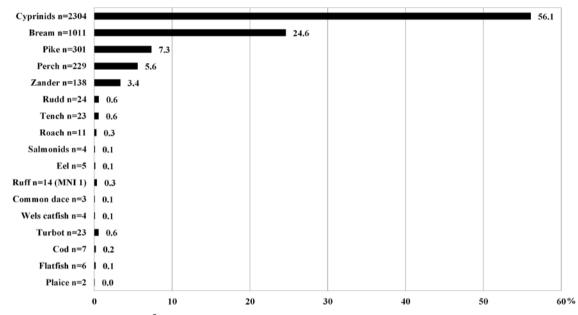


Fig. 20. Fish bone taxa from layer B of Šventoji 2/4. Compiled by G. Piličiauskienė.

pike (*Esox lucius*; 7.3 %), perch (*Perca fluviatilis*; 5.6 %), and zander (*Sander lucioperca*; 3.4 %) were identified. Marine species, such as European plaice (*Pleuronectes platessa*), Atlantic cod (*Gadus morhua*) and turbot (*Scophthalmus maximus*) accounted for only 0.9 % of the whole fish bone assemblage and bones of migratory fish, such as salmonids and eel (*Anguilla anguilla*) were even more scarce (Fig. 20). The length of cyprinids varied from 5–10 cm to 45–50 cm. Most breams that were caught were 30–45 cm long and tench were 30–35 cm long. However, rudd and roach were much smaller. Among pike and zander individuals that were 30–80 cm long prevailed, while perch was represented by individuals of various

sizes (Fig. 21). Marine species were represented by small individuals: plaice were between 15–25 cm, cod were between 30–40 cm and turbot were between 30–50 cm long.

127

Data from identified fish bones from layer B indicate that Šventoji 2/4 was used as a freshwater fishing site at the end of the Subneolithic. The main catch of the last hunters-gatherers were medium size cyprinids and were mostly bream. It is important to note that results of our research are not consistent with zooarchaeological data from the trenches excavated in 1967–1995, according to which from 677 identified fish bones from layer B, pike bones made up 74.9 %, while cyprinid bones accounted for only 12.8 % (Stančikaitė

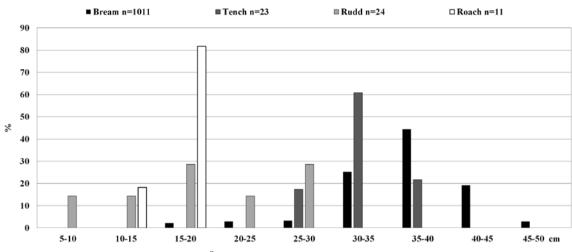


Fig. 21. Length of cyprinids from layer B of Šventoji 2/4. Compiled by G. Piličiauskienė.

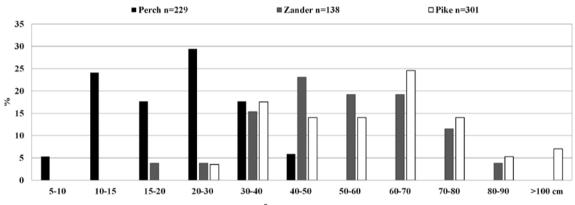


Fig. 22. Length of predatory fish species from layer B of Šventoji 2/4. Compiled by G. Piličiauskienė.

et al. 2009). Furthermore, previous data shows that mostly large and very large fish was caught at Šventoji 4 (Rimantienė 2005). This inconsistency between the previous and new zooarchaeological data results from the different field research methods used. During the 1967–1995 excavations, the majority of fish bones were collected by hand, while in 2014 the majority of fish bones were obtained by wet sieving the sediments through a 1 mm size mesh. Therefore, the most recent data is much more representative and includes the bones of smaller fish. This conclusion is supported by the investigations of the fish bone assemblage from the 1997–1998 excavations. In the 1997–1998 season, fish bones were also sieved from soil samples similar to the excavations in 2014 (Daugnora 2000). From the 578 identified fish bones found in layer B, bones of cyprinids made up 46 %, while pike accounted only for 10.7 % (Stančikaitė *et al.* 2009), cyprinids dominated over pike just like in the assemblage from the 2014 excavations. Significant species-related changes that depend on the excavation techniques have been documented in many other cases (see Hamilton-Dyer *et al.* 2016 and references cited within).

Another interesting feature of the fish bone assemblage from layer B is the unnatural predominance of cranial and fin bones over vertebrae. The most plausible explanation for this is that initial processing of freshly caught fish took place directly at the fishery. Fish heads and, possibly, entrails too were discarded into the water, while remaining parts of fish were transported to dwelling sites. Bones of very small fish including vertebrae could have entered the cultural layer together with the entrails of predatory fish. The question of the marine species found at Šventoji 2/4, however, is more complicated. Turbot lives at a depth of 20–70 m and cod at a depth of 150–200 m (Muus, Dahlstrøm 1989). These taxa could have been caught further from the coast. The only way to catch them in prehistory was with a rod and line; however, no fishing hooks were found in any of Šventoji Subneolithic and Neolithic sites. It seems that bones of marine fish could have ended up at Šventoji 2/4 site together with seal entrails. Numerous seal metapodia and phalanx bones, as well as butchering marks on seal bones, provide evidence for seal butchering onsite (Piličiauskienė et al. in prep.).

The presence of ide (Leuciscus idus) at Šventoji 2/4 and other Šventoji sites requires a special explanation. We did not find any ide bones when analyzing the osteological material from the 2014 excavations. Likewise ide bones were not identified by J. Sloka in an earlier study (Rimantienė 1996b, X table). They are also absent among the fish bones from the 1997-1998 excavations identified by A. K. Hufthammer at the University of Bergen (Stančikaitė et al. 2009), and they were not reported among the fish bones from 1989-1990 excavations by Daugnora (2000) either. Ide bones are reported to be present almost in all assemblages from the older excavations at the Šventoji Subneolithic-Neolithic sites only in 2009 paper (Stančikaitė et al. 2009), most likely after the reanalysis of the fish bone collections by L. Daugnora. In regard to this information, we are sceptical about the validity of identified ide bones at Šventoji sites, although we are not able to verify our doubts because fish bone collections from older excavations are not available to us.

CHRONOLOGY

Today, 43 radiocarbon dates are available for Šventoji 2/4 and they put the site among the most extensively radiocarbon dated archaeological sites in Lithuania⁵ (Table 6). However, very often the locations of ¹⁴C dated samples were not reported precisely. On the other hand, not all ¹⁴C dates are correct and not all correctly date the find layers because of the reservoir effect. The plot of calibrated ¹⁴C dates gives a misleading impression that the site was continuously used for 1300 years (Fig. 23). However, this illusion will be exposed using data from the 2014 trench, stratigraphy and age-depth modelling of terrestrial ¹⁴C dates.

Sixteen of the 43 ¹⁴C dates obtained at Šventoji 2/4 were taken from samples collected in 2014 trench. Dating terrestrial and aquatic materials from the same contexts allowed for the estimation of the radiocarbon freshwater and marine reservoir effects, which contributed to the older age of a significant number of ¹⁴C dates at Šventoji 2/4. The freshwater reservoir effect, in the order of 320-510 yr, was estimated for the Šventoji lagoonal lake around 3000 cal BC. The marine reservoir effect of 190 ± 43 yr was estimated for the southeastern coast of the Littorina Sea for the same period. We also documented that in addition to ¹⁴C dates of fish and seal bones, the dates of charred food remains, and human and dog bones were also affected by the radiocarbon reservoir effects. This research has been published elsewhere further in detail (Piličiauskas, Heron 2015; Piličiauskas et al. 2017b). Having these significant aquatic reservoir effects in mind, we decided to not use radiocarbon dates that are or might be older due to aquatic reservoir effects when building site chronology.

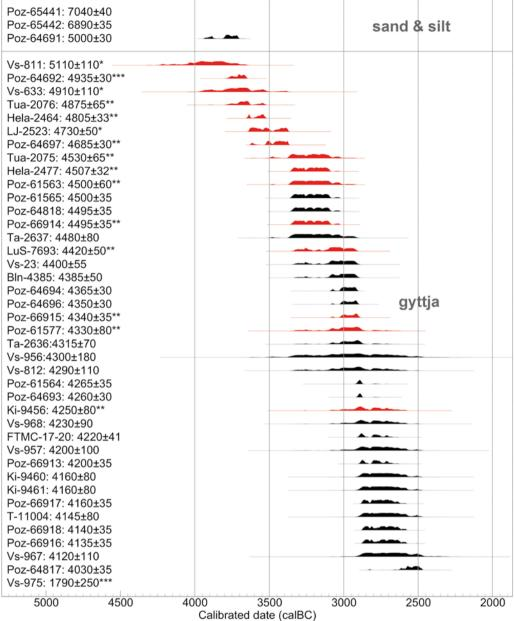
The two oldest dates from the 2014 trench, Poz-65441: 7040 \pm 40 BP and Poz-65442: 6890 \pm 35 BP, have been produced by twigs of unidentified wood

⁵ Forty-four ¹⁴C dates are available for Daktariškė 5 site (Piličiauskas 2018).

SN S	14C Jata waane BD	201 BC (05 4 07)	Daccuintion	Defenence
	$Poz-65441: 7040 \pm 40$	6006-5842	unidentified wood twig below archaeological layer, 2014 trench	this study
2	<i>Poz-65442</i> : 6890 ± 35	5873-5712	unidentified wood twig below archaeological layer, 2014 trench	this study
3	Vs-811: 5110 ± 110*	4229-3661	vertical wooden pole	Rimantienė 2005
4 I	Poz-64691: 5000 ± 30	3939-3702	unidentified wood bark fragment (No. 990) below archaeological layer, 2014 trench	this study
5	Vs-633: 4910 ± 110*	3961-3382	worked wood	Rimantienė 2005
9	Tua-2076: 4875 ± 65**	3892-3520	fish bones from layer B	Rimantienė 2005
~	Hela-2464: 4805 ± 33**	3653-3522	foodcrust from Porous Ware potsherd, 2005 excavations	Piličiauskas et al. 2012a
8	LJ-2523: $4730 \pm 50^{*}$	3636-3375	wooden idol	Rimantienė 2005
9	Poz-64697: 4685 ± 30**	3626-3370	pike mandible (No 917–918) from, fish bone' layer, 2014 trench	Piličiauskas, Heron 2015
10	Tua-2075: 4530 ± 65**	3498–3020	dog bone	Rimantienė 2005
Ξ	Hela-2477: 4507 ± 32**	3352-3097	foodcrust from GAC potsherd	Piličiauskas et al. 2012a
12 I	Poz-61563: 4500 ± 60**	3369–2945	foodcrust from Porous Ware potsherd No 34, 2006 excavations	Piličiauskas, Heron 2015
13 I	Poz-61565: 4500 ± 35	3355-3091	plant fibre inside repair hole in Porous Ware potsherd No 553, 2002 excavations	Piličiauskas, Heron 2015
14 I	Poz-64818: 4495 ± 35	3352-3037	ash stick No 883 with cut and charred end, 7-year-old deciduous tree, 2014 trench	this study
15	Ta-2637: 4480 ± 80	3366–2923	no data	Rimantienė 2005
16 I	LuS-7693: 4420 ± 50**	3332-2915	ringed seal pelvis	Ukkonen et al. 2014
17	Vs-23: 4400 ± 55	3331-2903	wood from layer B	Rimantienė 2005
18	Bln-4385: 4385 ± 50	3323-2898	vertical pole	Rimantienė 2005
19 I	Poz-64694: 4365 ± 30	3087-2906	twig of deciduous tree (No 917-918) from, fish bone' layer, 2014 trench	Piličiauskas, Heron 2015
20 I	Poz-64696: 4350 ± 30	3081–2901	charred water chestnut (No 917–918) from, fish bone ^c layer, 2014 trench	Piličiauskas, Heron 2015
21 I	Poz-66915: 4340 ± 35**	3082-2893	seal bone No 696, 2014 trench	Piličiauskas, Heron 2015
22 I	Poz-61577: 4330 ± 80**	3335-2700	human skull fragment from 0.7 m depth	Piličiauskas et al. 2017a
23	Ta-2636:4315 ± 70	3324-2697	lime bast bucket (identified macroscopically)	Rimantienė 2005
24	Vs-956:4300 ± 180	3498-2469	charred wood from the bottom part of the archaeological layer at 1.7 m depth	Rimantienė 2005
25	Vs-812: 4290 ± 110	3332-2581	worked wood from the depth of 1.95 m	Rimantienė 2005
26 I	Poz-61564: 4265 ± 35	3001–2706	plant fibre inside repair hole in Porous Ware potsherd No 34, 2006 excavations	Piličiauskas, Heron 2015
27 I	Poz-64693: 4260 ± 30	2921–2762	charred lime bast (?) rope inside drilled hole in GAC potsherd No 205, 2014 trench	Piličiauskas, Heron 2015
28 I	Ki-9456: 4250 ± 80**	3087-2581	seal rib bones	Rimantienė 2005
29	Vs-968: 4230 ± 90	3089-2502	horizontal stake at 1.25 m depth	Rimantienė 2005
30 1	FTMC-17-20: 4220 ± 41	2910-2671	foodcrust from GAC potsherd No 1059, 2014 trench	this study
31	Vs-957: 4200 ± 100	3077-2491	horizontal stake at 0.6 m depth	Rimantienė 2005
32 I	Poz-66914: 4495 ± 35**	3352-3037	foodcrust from Porous Ware potsherd No 1060, 2014 trench	Piličiauskas, Heron 2015
33 I	Poz-66913: 4200 ± 35	2897-2671	plant fibre inside repair hole in Porous Ware potsherd No 1060, 2014 trench	Piličiauskas, Heron 2015
34 I	Ki-9460: 4160 ± 80	2907–2496	aurochs bones	Rimantienė 2005
35 I	Ki-9461: 4160 ± 80	2907-2496	aurochs bones	Rimantienė 2005
36 I	Poz-66917: 4160 ± 35	2880-2628	hazelnut shell No 311, 2014 trench	Piličiauskas, Heron 2015
37	T-11004: 4145 ± 80	2901–2492	wooden bow at 1.15 m depth	Rimantienė 2005
38 I	Poz-66918: 4140 ± 35	2875-2601	2014, hazelnut shell No 743, 2014 trench	Piličiauskas, Heron 2015
39 I	<i>Poz-64692</i> : 4935 ± 30***	3775-3652	unidentified wood bark artefact No. 1467, 2014 trench	this study
40 I	Poz-66916: 4135 ± 35	2873-2588	unidentified wood bark artefact No. 1467, 2014 trench	this study
41	Vs-967: 4120 ± 110	2925-2348	wooden pole at 0.65 m depth	Rimantienė 2005
42 I	Poz-64817: 4030 ± 35	2832-2471	hazelnut shell No 112, 2014 trench	this study
43 1	Vs-975: 1790 \pm 250***	396 BC-685 AD	wooden tool (,share') from square 30v found at 1 m depth (outlier)	Mažeika, Petrošius 1998

Table 6. ¹⁴C dates from Šventoji 2/4. Dates obtained for samples from 2014 trench are indicated in Italic. Paired dates obtained from the same potsherd and wooden artefact are shaded. * – dates from wood, which may be older due to unknown factors; ** – dog, seal, fish and human bone and charred food residue dates, which have been proved to be or might be older due to aquatic reservoir effects, *** – wood dates which are certainly outliers.

GYTIS PILIČIAUSKAS, GIEDRĖ VAIKUTIENĖ, DALIA KISIELIENĖ, ALDONA DAMUŠYTĖ, GIEDRĖ PILIČIAUSKIENĖ, KĘSTUTIS PESECKAS, LUKAS GAIŽAUSKAS



OxCal v4.3.2 Bronk Ramsey (2017); r:5 IntCal13 atmospheric curve (Reimer et al 2013)

Fig. 23. Calibration plot of all ¹⁴C dates available for Šventoji 2/4 site. * – dates from wood, which may be older due to unknown factors; ** – dog, seal, fish and human bone and charred food residue dates, which have been proved to be or might be older due to aquatic reservoir effects, *** – wood dates which are certainly outliers. 95.4 % probability ranges of certain and suspected outliers were coloured in red. *Created by G. Piličiauskas*.

recovered from marine sediment layers of silt and fine sand, lying below the archaeological layers. However, both dates do not represent the actual age of the sediment deposition (Fig. 4A). Their calibrated ages fall between 6000–5700 cal BC, but from the radiocarbon dates of paleosols and *in situ* standing tree stumps uncovered at other Šventoji sites, we know that the sea coastline was further to the west at that time (Piličiauskas *et al.* 2012; 2015). Radiocarbon dated wood twigs had to be redeposited from topsoil

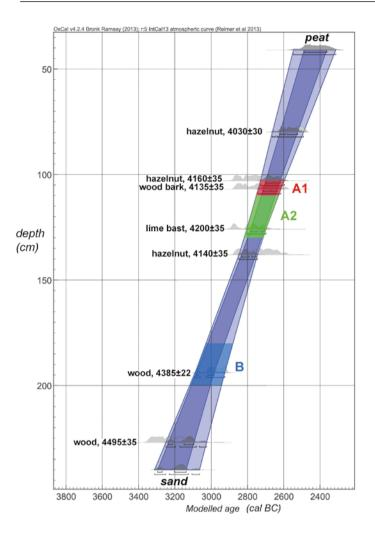


Fig. 24. Age-depth model compiled for lacustrine sediments (gyttja) at Šventoji 2/4 site from ¹⁴C dates of terrestrial samples from 2014 year's trench. Note that the depths of distinct cultural layers could not be defined very precisely because of the low density of potsherds. A projection of ¹⁴C dates from samples collected at various places of the trench into a single column may introduce additional error. *Created by G. Piličiauskas*.

or peat layers, which were eroded by advancing sea water. Only a few hundred years later, the dated plant fragments became trapped within the silt and sand at the bottom of the sea. It probably occurred ca. 5000 cal BC during the maximum transgression of the Littorina Sea.

Among the new ¹⁴C dates presented in this paper, we immediately took care to note, test, and finally prove that one of the dates was a clear outlier. The date Poz-64692: 4935 \pm 30 BP of bark artefact No 1467 was older than the hazelnut shell dates from the same depth by about 800 yr. There was only a slight possibility that this artefact has been rewashed from older deposits and redeposited in gyttja. However, after re-dating it in the same lab, the correct date was obtained – Poz-66916: 4135 \pm 35, which was consistent with the context dates. Unfortunately, our efforts together with the head of the lab to find out the source of the error gave no results.

One of the most important tasks was the building of the age-depth model. It was required in order to date the 3 archaeological layers documented. It also was helpful in order to gain a more precise dating of the pottery transition from the Subneolithic to Neolithic, since the transition coincided with the large plateau of 2880-2580 cal BC in the calibration curve. Firstly, all terrestrial ¹⁴C dates were projected onto the profile of the trench (Fig. 4A). Then, 7 ¹⁴C dates were projected into a single column in the middle part of the trench, while trying to keep them within the same horizon. A projection point was chosen in the middle part of the trench, as most of the samples for ¹⁴C dating concentrated there and because it required the least distance during projection. Relative depths of projected dates were calculated from the profile and an age-depth model was

created using OxCal v4.2.4 software. A constant sedimentation rate was chosen for modelling as the amount and spatial information of projected dates was not sufficient and precise enough to reveal changes in sedimentation rate. When archaeological layers were superimposed on the age-depth model, their durations became quantifiable with the different probability ranges (Fig. 24). After the extrapolation of modelled age to the bottom and the top of the gyttja, the estimation of rate and duration of gyttja deposition also became possible.

Using the compiled age-depth model (Fig. 24), it was estimated that gyttja was accumulating from 3290/3130 until 2490/2370 cal BC. Assuming a constant rate of sedimentation, 2 meters of gyttja had to have accumulated in about 800 years with 2.5 mm of sediment deposited every year. The older archaeological layer B may have accumulated in 80 years and dates to 3110/3000-3020/2930 cal BC. Then, a break in human activity for about 200 years is indicated by a 0.5 m thick gyttja containing very few artefacts and no pottery. The next archaeological layer (A2) then follows, which accumulated in another 80 years and dates to 2800/2720-2720/2650 cal BC. And finally, it was covered by a thin Neolithic layer A1 which dates to 2720/2650-2700/2620 cal BC and perhaps accumulated in the span of only two or three decades. However, the model does not necessarily show the real duration of the GAC phase in Šventoji, which may have been longer. During older excavations at Šventoji 2/4, thicker GAC layers with more abundant pottery have been uncovered (Rimantienė 2005, Fig. 13). The lake became overgrown until 2490/2370 cal BC, although deposition of human waste ceased several hundred years before.

The age-depth model confirms that Šventoji 2/4 was contemporaneous with dwelling sites on the eastern bank of lagoonal lake, namely Šventoji 23 and 26, dating to 3200-2600 cal BC (Piličiauskas 2016). This observation is important for interpreting site function and reconstructing settlement systems. Furthermore, the age-depth model raises doubts about some of the ¹⁴C dates obtained from the wood artefacts from Šventoji 2/4. An extrapolated age suggests that gyttja deposition started ca. 3200 cal BC. Three dates of wooden artefacts found in the gyttja are older than 3200 cal BC - Vs-811: 5110 ± 110 BP (4229-3661 cal BC), Vs- $633: 4910 \pm 110$ BP (3961-3382 cal BC) and LJ- $2523: 4730 \pm 50$ BP (3636-3375 cal BC). Theoretically, these dates may be correct and the

extrapolated age of the beginning of gyttja deposition may be too young, since the age-depth model did not consider a possibility that the oldest gyttja might have been eroded, perhaps several times, by resumed water flow, which is demonstrated by lenses of gravelly sand, documented in the bottom part of gyttja (Fig. 4A). However, in this case, we acknowledge that all three wooden artefacts, including the famous wooden idol (Rimantienė 2005, cover picture), are not related to the oldest archaeological layer B, but predate it. A good example of this possibility is the antler elk staff found within the same paleochannel at Šventoji 3, which is located nearby. The staff has been recently dated to (KIA-51366) 4766 ± 31 BP (3640-3510 cal BC) (Iršėnas et al. 2018). The researcher described that it was found 'in the very bottom of the lake', which means that it came from the very bottom of gyttja (Rimantienė 1979). However, some other arguments further strengthen the doubts on the correctness of the oldest wood dates at Šventoji 2/4. One of them is the very large uncertainty (± 110) of Vs-811 and Vs-633 dates. An even larger uncertainty of \pm 250 yr has been measured for another date from Šventoji 2/4 – Vs-975: 1790 ± 250 BP (396 BC-685 AD). The dated wooden tool was found in gyttja at a depth of 1 m, while the age-depth model shows that gyttja's deposition stopped around 2400 cal BC instead of in Iron Age (Fig. 24). It is very likely that in all cases with larger uncertainties the amount of carbon was not enough to obtain a correct ¹⁴C date. The date of wooden idol LJ-2523: 4730 ± 50, 3636-3375 cal BC was made in Scripps (UCSD) La Jolla laboratory (USA) in about 1980. Only two samples from Šventoji were dated in this lab. And the second one, a wooden pile or stick from Šventoji 1, also yielded an older age (LJ-2528: 4640 ± 60 BP, 3633-3123 cal BC) compared to the dates made at other labs, the medians of which are between 3200 and 2400 cal BC (Rimantienė 2005).

NATURAL HISTORY OF THE SITE

The available geological and paleoecological data enables us to reconstruct the natural history of the Šventoji 2/4 site area. Until ~5000 cal BC, the area of Šventoji 2/4 was a dryland, covered by forests and bogs. Paleosols dating to this period are found in many places in Šventoji, sometimes with tree stumps still standing *in situ* (Piličiauskas *et al.* 2012b). However, at Šventoji 2/4 ancient paleosols were eroded during the maximal transgression of Littorina Sea ca. 5000 cal BC. During this period silt and fine sand with remains of *Macoma balthica*, *Cardium edule*, and *Mytilus edulis* were deposited (Fig. 4 and 5).

The regression of the Littorina Sea began in 4750-4500 cal BC in the southeastern part of the sea. It transformed the littoral zone, firstly into an open bay (diatom sample DT3) and then later into a lagoon (DT4 and 5), with only a limited connection to the sea. Prevailing fresh-brackish benthic diatoms (Epithemia turgida, E. adnata) indicate mainly freshwater and a shallow, calm sedimentary environment. A few percent of brackish benthic Diploneis smithii var. rhombica and Campylodiscus clypeus diatoms means that this water body had a connection with the sea and a small inflow of brackish water existed. This correlates well with plant macrofossil data. The species of shallow-water habitats are dominating among macrophytes. Some of them are halophytes (Ruppia maritima, Salicornia europaea), which spread in the brackish bodies of water or marshes in the coastal areas.

At ca. 3500 cal BC the research area became a dryland, although dryland deposits did not survive. Evidence for the dryland period comes from the main and most interesting geological feature at Šventoji 2/4 – the paleochannel. A fragment of its bed, 0.5 km long and 50–60 m wide, is visible in the modern landscape (Fig. 2). The 2014 trench and boreholes revealed the topography of its bottom and

documented its fill (Fig. 4 and 5). The paleochannel is up to 2.5 m deep, and it was rapidly sculpted within lagoonal and marine sediments by a powerful flow of water. There are almost no alluvial deposits left by this event with the exception of a thin and discontinuous gravel interlayer, intruded in between marine sand and lacustrine gyttja (Fig. 5). It was most likely caused by the abrupt draining of the large lagoonal lake, which rose above the level of the Littorina Sea because of the ongoing post-glacial fluctuations in the earth's crust. This occurred sometime between 3700 and 3300 cal BC.

Very soon after the formation of the erosional channel, accumulation of mainly freshwater gyttja started within it as well as on its banks. Sedimentation of gyttja continued for 800 years, 3290/3130 -2490/2370 cal BC. Trapa natans as well as Bithynia tentaculata, Sphaerium solidum and Unio sp. are indicators of a shallow and warm freshwater basin, while few lenses of coarse or gravelly sand embedded within the lower part of gyttja point to occasional flows. Predominant freshwater-brackish planktonic (Aulacoseira ambigua, A. granulata) and epiphytic (Pseudostaurosira brevistiata) diatoms confirm a shallow, almost freshwater sedimentary environment. Fresh water inflow to the lake prevailed, but a small amount of brackish benthic diatoms in the sediments indicate a constant, although insignificant inflow of brackish water from the sea. All halophytes disappeared from the macroflora. Nymphaea alba, Najas marina and Potamogeton perfoliatus prevailed among the water plants. At the same time, shoreline plants (Typha latifolia, Schoenoplectus lacustris) and plants of dampish, nutrient rich habitats (Urtica dioica, Persicaria lapathifolia) started to spread. It is possible that small muddy islands existed along the edges of the paleochannel. Around 2400 cal BC, the paleochannel was filled with gyttja almost to the brim, and the lake became entirely overgrown, at least at Šventoji 2/4. After that, the formation of peat began.

CULTURAL HISTORY AND SITE FUNCTION

The oldest signs of human occupation in the Šventoji area are known from higher lying riverine sites and not from lagoonal/lacustrine sites, since lagoons only formed later on. A Late Mesolithic pithouse has been recently excavated at Šventoji 40 and dated to ca. 6000 cal BC (Piličiauskas 2018). Šventoji 2/4 had to be dryland at the time, but the paleosol with all of its potential remains of human activities have been removed by the maximal transgression of the Littorina Sea ca. 5000 cal BC. During ca. 4000–3500 cal BC, the Šventoji 2/4 area was in the middle of the lagoon because of the sea regression. The eastern bank of this lagoon was occupied by Comb Ware people, as has recently been demonstrated by the excavations at Šventoji 43 (Piličiauskas et al. 2019). Sediments of this lagoon remained almost uninvestigated at Šventoji 2/4. However, in the 2014 trench, a concentration of pike bones was documented, which was clearly embedded into a laminated lagoonal sediment and not within lacustrine gyttja. It is unclear whether it is of natural or anthropogenic origin, but it would be sensible to expect to find some archaeological finds at the bottom of the lagoon, where Comb Ware people fished pike and zander (Piličiauskas et al. 2019).

People definitely appeared at Šventoji 2/4 soon after the formation of the paleochannel ca. 3500 cal BC. However, wooden artefacts from the bottom part of the gyttja are very few and pottery is completely absent (Fig. 4B). These finds reflect only episodic activities. This picture of very limited activity at the site changed considerably in 3110/3000–3020/2930 cal BC when enormous numbers of freshwater fish bones were deposited on the northwestern slope of the paleochannel together with other human waste (Fig. 4B). During this period, Šventoji 2/4 was used for extensive fishing of freshwater taxa, mostly bream (*Abramis brama*), pike (*Esox lucius*), perch (*Perca fluviatilis*), and zander (*Sander lucioperca*). Gyttja also accumulated on the banks of the paleochannel, although it survived unploughed only at isolated locations. This means that the banks were permanently or repeatedly flooded by water. It is most likely, that the paleochannel became the deepest part of a large and very shallow lagoonal lake. Consequently, it had less vegetation and was preferred by migrating and wintering fish as well as by travelling and fishing people. The water was fresh and stagnant or sluggish and the lake was fed by Šventoji River.

Three explanations for the formation of Šventoji 2/4 have been previously suggested. Rimantiene once hypothesized that settlements existed on the bank of the paleochannel and their finds were washed down and transported to its bed by the transgressing Littorina Sea (Kabailienė, Rimantienė 1998). Concurrently, the site was interpreted as a fishing station, which accumulated large amounts of human waste left during fishing expeditions (Rimantienė 1996a; 2005). And finally, the idea of a pile dwelling was suggested by A. Girininkas (2005). Our research, however, supports the idea of a fishing station, which existed at some distance from the dwelling area. No signs of settlements dated to the Subneolithic have been found on the banks of the paleochannel, despite hundreds of test pits that have been excavated there (Fig. 2). Thin and very few poles were most likely used for fishing or boating and not for the building of pile dwellings. No remains of wooden platforms have been found either. The almost complete absence of amber, flint, and stone processing debitage is not compatible with the function of habitation. The wooden and bone tools found are mostly related to fishing activities. Many different fishing methods were employed, as is shown by remains of logboats, paddles, fish spears, fish fences, and baskets. Subneolithic fishermen clearly preferred the northwestern part of the paleochannel for their activities as it was deeper and had a steeper slope (Fig. 5). Human waste, which could not be related to fishing directly, was deposited

at Šventoji 2/4 mostly during fishing trips. However, deliberate transportation of human waste collected at dwelling sites and its discard directly at fisheries seems possible. Dene people in Canada transported their dwelling waste to fisheries, which sometimes were situated 19 km from their houses (Janes 1983). The distance between the Šventoji 2/4 fisheries and contemporary habitation sites on the eastern bank of the lagoonal lake is only between 1.5–2 km. The discard of settlement waste at fishing stations may involve both rational and ritual aspects.

Subneolithic fishing at Šventoji 2/4 may have taken place over hour-long visits or visits that lasted a few days. They also regularly installed and repaired fishing weirs and nets, collected the catch, and performed the initial processing of the catch. Zooarchaeological data shows that the main catch was of medium size cyprinids. Heads (and perhaps guts) of fish were removed on the spot and thrown back in the water. Only then, the catch was ready for transport to the dwelling sites situated on the eastern bank of the lake, for instance Šventoji 23 and 26. However, in 3020/2930 cal BC fishing ceased in the whole area of the paleochannel for about 200 years until after the deposition of layer A. The gap of about 0.5 meters between the lower and the upper archaeological layers was documented not only at Šventoji 2/4, but also at Šventoji 1 (Rimantienė 2005). There is no evidence for any dramatic environmental change during that period. The Subneolithic fishermen abandoned the Šventoji region for reasons unknown. Perhaps the first groups of Neolithic people may have entered the region already in 3020/2930-2800/2720 cal BC, although we have no direct proof of this, and it is difficult to speculate that the arrival of Neolithic migrants would have caused a break in the exploitation of the fisheries at Šventoji 2/4. In 2800/2720-2720/2650 cal BC, Subneolithic fishermen returned back to Šventoji 2/4. However, the paleochannel was not the same as 200 years before. The lake was shallower and perhaps fish were not as abundant. We may

assume that the Šventoji River found another way into the sea before the abandonment of the site. As a result, the Subneolithic layer A2 contains much less fish bones when compared to layer B. However, a large quantity of hazelnut shells were recovered in layer A2, which were almost absent in layer B. It seems that hazelnuts became a preferred snack for the Subneolithic fishermen during the formation of layer A2.

In 2720/2650 cal BC, Subneolithic Porous Ware pottery was replaced by Neolithic Globular Amphora Ware at Šventoji 2/4. This event coincides with the boundary between horizons A1 and A2. GAC people in the southeastern Baltic were raising domestic animals and consuming dairy products. However, aquatic resources were still frequently prepared in ceramic vessels. Food residue analysis has shown that freshwater fish were being processed in GAC vessels at Šventoji 2/4, although together with ruminant adipose and dairy products (Robson et al. 2019; Piličiauskas et al. 2018). However, fish bones were either very few or absent in layer A1 (Fig. 4B). It may indicate two changes. The initial processing of the catch directly at the fishery may have not been practised by GAC people. On the other hand, the catch may have become much smaller than in previous periods.

According to data from the 2014 trench, the GAC fishery existed at Šventoji 2/4 for a very short period, which did not exceed one hundred years (2720/2650–2700/2620 cal BC). However, we know from older excavations that in some places GAC potsherds were found in a thicker layer, which may have been deposited over several hundred years (Fig. 13). The end of human waste deposition in the gyttja is marked by a thin horizon of a lighter-coloured gyttja, which contained more clay (Fig. 4). The same interlayer of clayey gyttja has also been documented 200 meters to the northeast from the 2014 trench on the opposite side of paleochannel (Kurilienė *et al.* 2016). It is clear that some temporal change of sedimentation occurred in the environment over a wide area of the former lake.

However, it is hard to say what caused it, whether or how it was related to the cessation of human activities at Šventoji 2/4. The lake continued to exist even after the end of human activities for 200 years until it finally became overgrown in ca. 2400 cal BC. People returned to this boggy area only somewhere between 2400 and 2000 cal BC and only to a very restricted area of the site. At this time, a dwelling site or amber workshop was established on the dry gyttja on the northwestern bank of the paleochannel. It was identified from the clusters of flints and amber waste as well as from small fireplaces uncovered in 2006 (Brazaitis 2007). These remains were not yet radiocarbon dated, but the pottery found is classified as post-Corded Ware due to its mineral temper and cord ornamentation. It may have been produced in 2400-2000 cal BC. However, no bones were preserved in the dry archaeological layer of the post-Corded Ware settlement.

CONCLUSIONS

The exceptional preservation of archaeological remains at Šventoji 2/4 site was influenced by its very special function and topography. The site was used for several centuries by Subneolithic and Neolithic fishermen as a fishing station in the middle of the lagoonal lake. The site tells a story about the extraordinary scale, diverse methods, and elaborate strategies of fishing used by the last Subneolithic and first Neolithic people in coastal Lithuania. Šventoji 2/4 confirms that the GAC people were the first to bring Neolithic pottery, ideology, and stock-breeding to the Šventoji region. However, at the same time it demonstrates that the first Neolithic people in coastal areas continued to exploit the same fisheries that were intensively used by Subneolithic people. This may be considered as evidence that local hunters-gatherers joined Neolithic communities and ensured some economic continuity between the Subneolithic and Neolithic despite the radical changes in production of pottery.

Acknowledgements

We are thankful to Lembi Lõugas for assistance in the identification of fish bone taxa. We are also thankful to the two anonymous reviewers and Annette Hansen for their useful remarks and comments that helped improve the quality of this manuscript.

REFERENCES

Ahlqvist, A., 2007. The Finno-Ugrian Hydronymic Stem Voi- as a Reflex of the Former Area of Distribution of the Water Chestnut (Trapa natans). Helsinki: Department of Slavonic and Baltic Languages and Literatures.

Barinova, S. S., Medvedeva, L. A., Anissimova, O. V., 2006. *Diversity of algal indicators in environmental assessment*. Tel–Aviv: Pilies Studio.

Battarbee, R. W., 1986. Diatom analysis. *In:* Berglund, B., ed. *Handbook of Holocene Paleoecology and Paleohydrology*. Chichester: Wiley & Sons, 527–570.

Berggren, G., 1969. Atlas of Seeds and Small Fruits of Northwest-European Plant Species with Morphological Descriptions, Part 2, Cyperaceae. Lund: Berlingska Boktryckeriet.

Berggren, G., 1981. Atlas of Seeds and Small Fruits of Northwest-European Plant Species with Morphological Descriptions. Part 3, Salicaceae-Cruciferae. Stockholm: Swedish Museum of Natural History.

Bērziņš, V., 2008. Sārnate: living by a coastal lake during the East Baltic Neolithic, Acta Universitatis Ouluensis B, Humaniora 86. Oulu: Oulun Yliopisto.

Brazaitis, D., 2007. Šventosios 1-osios, 4-osios, 36-osios radimviečių ir jų aplinkos tyrinėjimai. *ATL* 2006 metais, 35–42.

Cappers, R. T. J., Bekker, R. M., Jans, J. E. A., 2006. *Digital Seed Atlas of the Netherlands*. Eelde: Barkhuis Publishing & Groningen University Library. Damušytė, A., 2011. Lietuvos pajūrio geologinė raida poledynmečiu. (Daktaro disertacija). (Post-Glacial Geological History of the Lithuanian Coastal Area. Doctoral Dissertation). Vilnius: Vilnius University.

Daugnora, L., 2000. Fish and seal osteological data at Šventoji sites. *LA*, 19, 85–101.

Girininkas, A., 2005. Ar buvo polinių gyvenviečių akmens amžiuje Lietuvoje? *Lituanistica*, 62 (2), 33–45.

Glöer, P., Meier-Brook, C., 1998. *Süsswassermollusken*. Hamburg: Deutscher Jugendbund fur Naturbeobachtung.

Grigas, A., 1986. *Lietuvos augalų vaisiai ir sėklos*. Vilnius: Mokslas.

Grimm, E.C., 1991–2011. *TILIA software version 1.5.12*. Illinois State Museum, Research and Collection Center, Springfield, USA.

Gurskas, A., 2010. *Lietuvos moliuskų katalogas*. Kaunas: Lututė.

Hamilton-Dyer, S., Brisbane, M., Maltby, M., 2016. Fish, feather, fur and forest: exploitation of wild animals in medieval Novgorod and its territory. *Quaternary International*, 460, 97–107.

Iršėnas, M., Butrimas, A., Rimkus, T., Slah, G., 2018. The Elks of Šventoji: taking another closer look. *Archaeologia Baltica*, 25, 125–139.

Janes, R.R., 1983. *Archaeological etnography among Mackenzie basin Dene, Canada*. Technical Paper 28. Calgary: Arctic Institute of North America.

Juodagalvis, V., Simpson, D.N., 2000. Šventoji revisited – the joint Lithuanian-Norwegian project. *LA*, 19, 139–151.

Kabailienė, M., Rimantienė, R., 1998. Holocene Changes in the Palaeoecological Conditions of the Lithuanian Coast around the Šventoji Settlement. *Pact*, 50 (II.10), 185–196.

Kessel, H., 1958. Neue Angaben über die Fauna subfossiler und recenter Mollusken der Esthnischen SSR. *Geologia Instituudi Uurimused*, III, 253–268. Koivisto, S., 2012. Subneolithic fishery from the Iijoki river estuary, Northern Ostro-bothnia, Finland, *Journal of wetland archaeology*, 12, 22–47.

Krammer, K, Lange–Bertalot, H., 1986–1991. Bacillariophyceae, 1–4 Teil. *In:* Ettl, H., Gerloff, J., Heynig, H., Mollenhauer, D., eds. *Süßwasserflora von Mitteleuropa, Band 2.* Stuttgart/Jena: Gustav Fischer Verlag.

Kurilienė, A., Piličiauskas, G., Vengalis, R., 2016. Žvalgomieji tyrimai Šventosios senovės gyvenvietėje. *ATL 2015 metais*, 47–53.

Lozovski, V., 1999. Archaeological and ethnographic data for fishing structures. *In:* Coles, B., Coles, J., Jorgensen, M. S., eds. *Bog bodies, sacred sites and wetland archaeology, Proceedings of a conference held by WARP and the National Museum of Denmark, in conjuction with Silkeborg Museum, Jutland, September 1996.* Exeter: WARP, 139–145.

Muus, B. J., Dahlstrøm, P., 1989. *Havfisk og Fiskeri i Nordvesteuropa*. København: GEC Gads Forlag.

Oleninas, S., Daunys, D., Labanauskas, V., 1996. Lietuvos priekrantės dugno biotopų klasifikavimo principai. *Geografijos metraštis*, XXIX, 218–231.

Piličiauskas, G., 2016. Lietuvos pajūris subneolite ir neolite. Žemės ūkio pradžia. *LA*, 42, 25–103.

Piličiauskas, G., 2018. *Virvelinės keramikos kultūra Lietuvoje 2800–2400 cal BC*. Vilnius: Lietuvos istorijos institutas.

Piličiauskas, G., Lavento, M., Oinonen, M., Grižas, G., 2011. New ¹⁴C dates of Neolithic and Early Metal period ceramics in Lithuania. *Radiocarbon*, 53 (4), 629–643.

Piličiauskas, G., Mažeika, J., Gaidamavičius, A., Vaikutienė, G., Bitinas, A., Skuratovič, Ž., Stančikaitė, M., 2012. New archaeological, paleoenvironmental, and ¹⁴C data from Šventoji Neolithic sites, NW Lithuania. *Radiocarbon*, 54(3–4), 1017–1031.

Piličiauskas, G., Kisielienė, D., Piličiauskienė, G., Gaižauskas, L., Kalinauskas, A., 2019. Comb Ware culture in Lithuania: new evidence from Šventoji 43. *LA*, 45, 61–97. Piličiauskas, G., Heron, C., 2015. Aquatic radiocarbon reservoir offsets in the Southeastern Baltic. *Radiocarbon*, 57(4), 539–556.

Piličiauskas, G., Luik, H., Piličiauskienė, G., 2015. Reconsidered Late Mesolithic and Early Neolithic of the Lithuanian coast: the Smeltė and Palanga sites. *Estonian journal of archaeology*, 19(1), 3–28.

Piličiauskienė, G., Piličiauskas, G., Gaižauskas, L., Peseckas, K., 2015. Archeologiniai tyrimai Šventojoje. *ATL 2014 metais*, 63–68.

Piličiauskas, G., Kisielienė, D., Piličiauskienė, G., 2017a. Deconstructing the concept of Subneolithic farming in the southeastern Baltic. *Vegetation History and Archaeobotany*, 26(2), 183–193.

Piličiauskas, G., Piličiauskienė, G., Jankauskas, R., Dupras, T., 2017b. Reconstructing Subneolithic and Neolithic diets of the inhabitants of the SE Baltic coast (3100–2500 cal BC) using stable isotope analysis. *Archaeological and Anthropological Sciences*, 9(7), 1421–1437.

Piličiauskas, G., Skipitytė, R., Heron, C., 2018. Mityba Lietuvoje 4500–1500 cal BC maisto liekanų keramikoje bendrųjų mėginių izotopinių tyrimų duomenimis. *LA*, 44, 9–41.

Rimantienė, R., 1979. Šventoji. Narvos kultūros gyvenvietės. Vilnius: Mokslas.

Rimantienė, R., 1980. Šventoji. Pamarių kultūros gyvenvietė. Vilnius: Mokslas.

Rimantienė, R., 1996a. Šventosios 4-oji radimvietė. *LA*, 14, 5–79.

Rimantienė, R., 1996b. *Akmens amžius Lietuvoje*. Vilnius: Žiburio leidykla.

Rimantienė, R., 2005. *Die Steinzeitfischer an der Ostseelagune in Litauen*. Vilnius: National Museum of Lithuania.

Robson, H. K., Skipitytė, R., Piličiauskienė, G., Lucquin, A., Heron, C., Craig, O. E., Piličiauskas, G., 2019. Diet, cuisine and consumption practices of the first farmers in the south-eastern Baltic. *Archaeological and Anthropological Sciences*, 11(8), 4011–4024. Schoch, W., Heller, I., Schweingruber, F. H., Kienast, F., 2004. *Wood anatomy of central European Species*. Online version: www.woodanatomy.ch.

Šivickis, P., 1960. *Lietuvos moliuskai ir jų apibūdinimas*. Vilnius: Valstybinė politinės ir mokslinės literatūros leidykla.

Snoeijs, P. ed. 1993. Intercalibration and distribution of diatom species in the Baltic Sea, vol.1. *The Baltic marine biologists publication*, 16a. Uppsala: Opulus press.

Snoeijs, P., Vilbaste, S. eds. 1994. Intercalibration and distribution of diatom species in the Baltic Sea, vol. 2. *The Baltic marine biologists publication*, 16b. Uppsala: Opulus press.

Snoeijs, P., Potapova, M. eds. 1995. Intercalibration and distribution of diatom species in the Baltic Sea, vol. 3. *The Baltic marine biologists publication*, 16c. Uppsala: Opulus press.

Snoeijs, P., Kasperovičienė, J. eds. 1996. Intercalibration and distribution of diatom species in the Baltic Sea, vol. 4. *The Baltic marine biologists publication*, 16d. Uppsala: Opulus press.

Snoeijs, P., Balashova, N. eds. 1998. Intercalibration and distribution of diatom species in the Baltic Sea, vol. 5. *The Baltic marine biologists publication*, 16e. Uppsala: Opulus press.

Stančikaitė, M., Daugnora, L., Hjelle, K., Hufthammer, A.K., 2009. The environment of the Neolithic archaeological sites in Šventoji, Western Lithuania. *Quaternary international*, 207(1–2), 117–129.

Tavast, E., 2000. Subfossil molluscs shells of the Baltic Sea and the possibilities of their usage in the stratigraphy and correlation of the Baltic Sea sediments. *Geologos*, 5, 31–40.

Van Dam, H., Mertens, A., Sinkeldam, J., 1994. A coded checklist and ecological indicator values of freshwater diatoms from the Netherlands. *Journal of Aquatic Ecology*, 28, 117–133.

Wheeler, E. A., 2011. InsideWood – a web resource for hardwood anatomy. *IAWA Journal*, 32(2), 199–211.

Ванкина, Л. В., 1970. *Торфяниковая стоянка Сарнате*. Рига: Зинатне.

ABBREVIATIONS

Лозе, И. А., 1988. Поселения Каменного Века Лубанской Низины. Мезолит, Ранний и Средний Неолит. Рига: Зинатне. ATL – Archeologiniai tyrinėjimai Lietuvoje LA – Lietuvos archeologija

ŠVENTOJI 2/4 IŠ ARČIAU – STRATIFIKUOTA AKMENS AMŽIAUS (3200–2600 CAL BC) ŽVEJYBVIETĖ LIETUVOS PAJŪRYJE

Gytis Piličiauskas, Giedrė Vaikutienė, Dalia Kisielienė, Aldona Damušytė, Giedrė Piličiauskienė, Kęstutis Peseckas, Lukas Gaižauskas

Santrauka

Šventoji 2/4 yra viena iš didžiausių akmens amžiaus radimviečių, tyrinėtų Lietuvos pajūryje (1 pav.). 2300 m² plotas buvo ištirtas per 1967, 1969, 1972, 1986–1995, 1997–1998, 2002–2005 ir 2014–2015 metus (2 pav.; Rimantienė 1979; 1980; 1996a; 2005; Juodagalvis, Simpson 2000; Brazaitis 2007; Piličiauskas *et al.* 2012; Piličiauskienė *et al.* 2015; Kurilienė *et al.* 2016). Archeologus ji traukė geru radinių išlikimu, stratigrafija, puikiomis aplinkos tyrimų perspektyvomis. Šiame straipsnyje pristatoma 2014 m. kasinėjimų medžiaga ir jos įvairių laboratorinių tyrimų rezultatai.

Radimvietė yra smėlingoje Litorinos jūros terasoje, suformuotoje apie 5000 cal BC per maksimalią transgresiją, daug kur padengtoje vėliau buvusių ežerų nuosėdomis (gitija). Ji rasta Mikelio Balčiaus 1966–1967 m. melioruojant pajūrio pelkes. Radimvietės archeologinis sluoksnis yra paplitęs apie 500 m ilgio ir 60 m pločio juostoje eroziniame duburyje. 2014 m. buvo ištirta 18 m ilgio ir 2 m pločio perkasa, orientuota statmenai duburio krantui (3, 4 pav.). Siekiant sudaryti viso duburio skersinį pjūvį, kitose jo vietose perkasos ašyje išgręžti devyni gręžiniai (2, 5 pav.). Po suarta durpe perkasoje aptiktas iki 2 m storio ežerinių nuosėdų sluoksnis – gitija (6 pav.). Giliau buvo lagūninės ir jūrinės nuosėdos – aleuritas ir smulkus smėlis. Panaši ir gręžinių stratigrafija.

pH matavimai parodė gitijoje esant vidutiniškai rūgščią aplinką, kurioje gerai išliko mediena, tačiau daug kur sunyko moliuskų kiauteliai (1 lent.). Iš išlikusių galima spręsti, kad gitija kaupėsi gėlo stovinčio arba vangiai tekančio vandens telkinyje (*Unio* sp., *Bithynia tentaculata, Sphaerium solidum, Valvata piscinalis*), o giliau esantys smėlis ir aleuritas – Litorinos jūros priekrantėje (*Macoma balthica, Cardium edule, Mytilus edulis*). Diatomėjų (7 pav.) ir makrobotaniniai (8 pav.; 2 lent.) tyrimai šią išvadą patvirtino, tačiau taip pat parodė, kad lagūninis ežeras susidarė laipsniškai, vis labiau nuo jūros smėlio baromis atsitveriančios įlankos vietoje. Sekliame lagūniniame ežere gausiai augo agaro riešutai.

Radimvietėje užfiksuoti 2 archeologiniai sluoksniai – A ir B, nors A pagal skirtingo tipo keramiką viršutinėje ir apatinėje jo dalyse dar gali būti skirstomas smulkiau į A1 ir A2 horizontus (5 pav.). Apatiniame B sluoksnyje rasta smailiadugnės, organinėmis priemaišomis liesintos porėtosios keramikos (anksčiau vadintos narviška), vienas beveik sveikas indas (9B, 10 pav.). Čia buvo ypač daug žuvų kaulų (11 pav.). Aukščiau buvusiame A2 horizonte taip pat aptikta porėtosios keramikos, o pačiame viršutiniame A1 – mineralinėmis priemaišomis liesintos, plokščiadugnės Rutulinių amforų kultūros keramikos (12 pav.). Anksčiau visas A sluoksnis buvo skiriamas tik šiai kultūrai, nes kitose vietose porėtosios keramikos jame buvo randama žymiai mažiau (13 pav.).

2014 m. perkasoje rasti 223 mediniai ir 123 keramikos radiniai (3 lent.). Kai kurios šukės buvo apvyniotos liepos (?) karna, todėl galėjo būti naudojamos kaip lengvi tinklų pasvarai (14 pav.). Daugiau tinklų pasvarų akmeniniai, kai kurie pagaminti iš smiltainio plokščių apskaldytais kraštais, tačiau dauguma – niekaip neapdirbtų. Titnago radinių buvo vos vienas - dvipolinis skaldytinis, gintaro - tik penki. Medinių kuolų rasta tik du, ir tie išvirtę. Tarp medžio radinių vyravo skiedros ir pušinės skalos, plačiai naudotos žvejybinėms užtvaroms ir bučiams gaminti (15 pav.). Kai kurie dirbiniai pagaminti iš medžio žievės (16 pav.). Rastas uosinis kaplys, dalis geldos (17 pav.), ungurių šakės (18 pav.). A2 sluoksnyje buvo lazdyno riešutų ir suanglėjusių plūduriuojančiojo agaro riešutų.

Rasta daugiau nei 20 000 kaulų fragmentų, tarp kurių tik 17 – laukinių žvėrių ir paukščių (4 lent.). Vyravo žuvų kaulai, kurių vos 14 buvo A1 horizonte, 311 - A2 ir apie 20 000 B sluoksnyje (5 lent.). Visuose sluoksniuose vyravo karpinės žuvys, mažiau buvo sterkų ir lydekų, visai mažai – jūrinių ir migruojančių žuvų (19-20 pav.). Anksčiau buvo nustatyta, kad Šventojoje 2/4 daugiausia gaudyti ne karšiai, o didelės lydekos. Skirtingi rezultatai gauti todėl, kad tada dauguma kaulų buvo rinkta ranka, o 2014 m. - sijota su vandeniu. Dauguma karšių buvo 30-45, o sterkai ir lydekos - 30-80 cm ilgio (21-22 pav.). Galvos ir pelekų kaulai sudarė 72,3, o slanksteliai – tik 7,7 % visų kaulų. Tai rodo, kad Šventojoje 2/4 pagautos žuvys buvo darinėjamos vietoje į vandenį išmetant nupjautas galvas, tada išgabentos į gyvenvietes. Otai ir menkės priešistorėje galėjo būti žvejojami atviroje jūroje toliau nuo kranto, tačiau Šventojoje visai nerasta tokiai žvejybai būtinų kabliukų, tad greičiausiai

negausūs jūrinių žuvų kaulai čia pateko su išmėsinėtų ruonių viduriais.

Šventoji 2/4 turi 43 radiokarbonines datas ir yra viena geriausiai datuotų Lietuvos akmens amžiaus vietovių (5 lent.). Tačiau nemažai šių datų yra klaidingos arba pasendintos vandens rezervuarų efektų (23 pav.). Buvo datuota 16 labai įvairių mėginių, paimtų iš 2014 m. perkasos. Projektuojant 7 sausuminės kilmės mėginių datas į vieną stulpelį buvo sudarytas amžiaus-gylio modelis giliausiai erozinio kanalo vietai (24 pav.). Pagal jį, gitija duburyje kaupėsi apie 800 metų maždaug po 2,5 mm per metus, o archeologiniai sluoksniai ir horizontai yra datuojami taip: B - 3110/3000-3020/2930 cal BC, A2 - 2800/2720-2720/2650 cal BC, A1 - 2720/2650-2700/2620 cal BC. Šventosios 2/4 radimvietė yra vienalaikė Šventosios 23 ir 26 gyvenvietėms rytiniame lagūninio ežero krante.

Nauji ir anksčiau atlikti tyrimai leidžia atkurti gamtinę ir apgyvendinimo raidą Šventojoje 2/4. Maždaug iki 5000 cal BC čia buvusi sausuma, kurios paviršių nuplovė maksimali Litorinos jūros transgresija. Vėliau sekusios regresijos metu jūros priekrantės zona virto įlanka, tada – lagūna, apie 3500 cal BC vėl išniro iš vandens. Tuomet jūrines ir lagūnines nuosėdas perskrodė galingas vandens srautas, išskaptavęs maždaug 500 m ilgio, 50–60 m pločio ir 2,5 m gylio duburį. Galbūt jį sukėlė ties Būtinge buvusio ežero vanduo, staiga prasiveržęs į jūrą nauju keliu. Tačiau srovė greitai liovėsi, o duburys ir jo krantai buvo užlieti seklaus ir šilto ežero, kuriame gausiai augo vandens riešutai. Ežeras uždumblėjo ir užaugo apie 2400 cal BC.

Seniausios žmonių veiklos liekanos Šventojoje 2/4 datuojamos apie 3500 cal BC, iš karto po erozinio kanalo susidarymo. Tačiau tai tik pavieniai radiniai, o intensyvi žvejyba prasidėjo vėliau, 3100/3000 cal BC. Užlietas kanalas tapo giliausia seklaus ežero vieta, kuri traukė tiek žuvis, tiek žvejus. Žvejota tinklais, užtvaromis su bučiais, žuvys badytos šakėmis. Polinės gyvenvietės nebuvo, visi statiniai naudoti žvejybai. Tikėtina, kad žvejybvietėje buvo ir aukojama, galbūt pilamos gyvenvietėse surinktos ir luotais atgabentos šiukšlės.

3020/2930 cal BC žvejyba liovėsi dėl nežinomų priežasčių, o ją atnaujino paskutiniai porėtosios keramikos gamintojai tik po 200 metų – 2800/2720 cal BC. Netrukus, 2800/2720 cal BC, žvejybvietę perėmė neolito žvejai – Rutulinių amforų kultūros žmonės, kurie jau augino naminius gyvulius, nors žvejybos irgi neatsisakė. Tik atrodo, kad dabar jau visos žuvys gabentos į gyvenvietes – žvejybvietėje nedarinėtos. Nuslūgus vandeniui ir užakus ežerui, erozinio duburio pakrantės tapo sausos, o titnago ir gintaro radiniai rodo, kad jose neolito pabaigoje apdirbdavo gintarą.

Šventoji 2/4 yra ypatinga archeologinė vietovė: ji pasakoja ne apie pastatus ir gyvenvietes, tačiau apie paskutinių medžiotojų-rinkėjų ir pirmųjų gyvulių augintojų žvejybos strategijas pajūrio regione. Ji rodo išliekant ekonomikos ir žvejybos tradicijų tęstinumą net ir iš esmės keičiantis kultūrai.

LENTELIŲ SĄRAŠAS

1 lent. Šventosios 2/4 archeologinio sluoksnio (gitijos), jūrinių nuosėdų (aleurito) ir gruntinio vandens pH vertės.

2 lent. Šventosios 2/4 makrobotaninių tyrimų rezultatai. Mėginių vietos pažymėtos 4 pav.

3 lent. Šventosios 2/4 2014 m. perkasos archeologinių radinių, įskaitant lazdyno riešutų kevalus ir sudegusius plūduriuojančiojo agaro riešutus, kiekiai archeologiniuose sluoksniuose ir horizontuose. * – beveik sveiko indo svoris neįtrauktas.

4 lent. Šventosios 2/4 2014 m. perkasos žinduolių ir paukščių kaulai (pagal kultūrinius sluoksnius ir horizontus).

5 lent. Šventosios 2/4 2014 m. perkasos žuvų kaulai (pagal kultūrinius sluoksnius ir horizontus).

6 lent. Šventosios 2/4 ¹⁴C datos. 2014 m. perkasoje paimtų mėginių datos išskirtos pasvirusiu šriftu. Kelios tos pačios šukės ir medinio dirbinio datos išskirtos pilku fonu. * – įtarimų keliančios medienos datos, ** – šunų, ruonių, žuvų, žmonių kaulų, taip pat suanglėjusio maisto datos, pasendintos arba galinčios būti pasendintos vandens rezervuarų efektų, *** – neabejotinai klaidingos datos.

ILIUSTRACIJŲ SĄRAŠAS

1 pav. Mezolito – bronzos amžiaus radimvietės Šventojoje. *G. Piličiausko brėž.*

2 pav. 1967–2015 m. archeologinių tyrimų perkasos, šurfai, gręžinių vietos Šventosios 2–6 radimvietėse. Topografinis pagrindas – pagal LIDAR duomenis. *G. Piličiausko brėž*.

3 pav. Šventosios 2/4 2014 m. kasinėjimai. G. Piličiausko nuotr.

4 pav. Šventosios 2/4 gamtinė (A) ir archeologinė (B) stratigrafija 2014 m. perkasoje. Pažymėtos mėginių, paimtų makrobotaniniams (MB1-9) ir diatomėjų (DT1-11) tyrimams, vietos. Sausuminės kilmės mėginių kalibruotas ¹⁴C amžius nurodytas kaip 95 % tikimybės intervalai. *G. Piličiausko brėž*.

5 pav. Erozinio kanalo pjūvis egzageruotas vertikaliai 3 kartus su moliuskų rūšių bei archeologinių sluoksnių (A1, A2, B) paplitimu. *G. Piličiausko brėž.*

6 pav. Šventosios 2/4 stratigrafijos erozinio duburio ŠV šlaite pavyzdys 2014 m. perkasoje. *G. Piličiausko nuotr.*

7 pav. Diatomėjų analizės rezultatai. Mėginiai išdėstyti nuo jauniausio viršuje iki seniausio apačioje pagal stratigrafiją (žr. 4A pav.). *G. Vaikutienės brėž*.

8 pav. Šventojoje 2/4 identifikuotų augalų rūšys, sugrupuotos į tris klases pagal augimvietes. *D. Kisielienės brėž*.

9 pav. Šventosios 2/4 B sluoksnio ir A2 horizonto porėtoji keramika. *G. Piličiausko nuotr. ir pieš.*

10 pav. Porėtosios keramikos indas su nulūžusiu smailiu dugnu 2014 m. perkasoje Šventojoje 2/4. *G. Piličiausko nuotr.* 11 pav. Gėlavandenių žuvų kaulų sankaupa Šventosios 2/4 radimvietės B sluoksnyje. *G. Piličiausko nuotr.*

12 pav. Rutulinių amforų kultūros šukės iš 2014 m. perkasos Šventojoje 2/4. *G. Piličiausko nuotr. ir pieš.*

13 pav. Archeologinė stratigrafija 2003 m. perkasoje Šventojoje 2/4. Viršutiniame sluoksnyje rasta 2 tipų keramikos. *L. Gaižausko brėž*.

14 pav. Porėtosios keramikos šukės iš 2014 m. perkasos Šventojoje 2/4 su augalinio pluošto liekanomis paviršiuje arba išgręžtose skylėse, galbūt naudotos kaip itin lengvi tinklų pasvarai. *G. Piličiausko nuotr.*

15 pav. Dalis žvejybinės užtvaros skydo arba bučiaus, pagaminto iš tarpusavyje liepos (?) karna sujungtų pušinių skalų ir lazdyno karčių karkaso, aptikta Šventosios 2/4 A2 horizonte. *G. Piličiausko nuotr*.

16 pav. Nenustatyto medžio žievė su suraižytu vidiniu paviršiumi Šventosios 2/4 A1 horizonte. *G. Piličiausko nuotr.*

17 pav. Uosinės geldos fragmentas Šventosios 2/4 B sluoksnyje. *G. Piličiausko nuotr.*

18 pav. Uosinės ungurių šakės Šventosios 2/4 A2 horizonte. *G. Piličiausko nuotr.*

19 pav. Žuvų iš Šventosios 2/4 A2 horizonto rūšys. *G. Piličiauskienės brėž.*

20 pav. Žuvų iš Šventosios 2/4 B sluoksnio rūšys. G. Piličiauskienės brėž.

21 pav. Karpinių žuvų ilgiai Šventosios 2/4 B sluoksnyje. *G. Piličiauskienės brėž.*

22 pav. Plėšriųjų žuvų ilgiai Šventosios 2/4 B sluoksnyje. *G. Piličiauskienės brėž.*

23 pav. Šventosios 2/4 kalibruotos ¹⁴C datos. * – įtarimų keliančios medienos datos, ** – šunų, ruonių, žuvų, žmonių kaulų, taip pat suanglėjusio maisto datos, pasendintos arba galinčios būti pasendintos vandens rezervuarų efektų, *** – neabejotinai klaidingos datos. Neabejotinai klaidingų arba įtartinų datų 95,4 % tikimybės intervalai išskirti raudonai. *G. Piličiausko brėž.*

24 pav. Amžiaus-gylio modelis, sudarytas ežerinių nuosėdų storymei (gitijai) Šventojoje 2/4 panaudojant sausuminės kilmės mėginių iš 2014 m. perkasos ¹⁴C datas. Pažymėtina, kad kultūrinių sluoksnių ir horizontų ribos netikslios dėl nedidelio keramikos tankio, o datų iš įvairių perkasos vietų projektavimas į vieną stulpelį galėjo lemti papildomą paklaidą. *G. Piličiausko brėž*.

> Gauta 2019 06 09 Priimta 2019 06 26